कार्यकारी सारांश

रेती उत्खननाच्या पर्यावरणीय व्यवस्थापन आराखड्याचा मसुदा

जिल्हा लातूर , महाराष्ट्र राज्य

(लातूर जिल्ह्यातील प्रस्तावित ०५ रेती घाटांच्या पर्यावरणीय जनसुनावणीकरिता)

प्रकल्प प्रवर्तक

जिल्हा खनिकर्म अधिकारी,जिल्हाधिकारी कार्यालय, लातूर

पर्यावरण सल्लागार

एन्व्हायरो टेकनो कंसल्ट प्रायव्हेट लिमिटेड ६८, महाकाली नगर -२ मानेवाडा चौकाजवळ , नागपूर ४४००२४.

जून २०२०

१.० प्रस्तावना

मा. जिल्हाधिकारी लातूर यांनी रेती/वाळू निर्गमीतीचे धोरण दि. ०३.०९.२०१९ अनुसार ०५ रेती घाट उत्खननासाठी प्रस्तावित केलेले असून जिल्हा खनिकर्म अधिकारी लातूर यांना विविध अनुमती घेणेकरिता प्रकल्प प्रवर्तक म्हणून नेमलेले आहे.

सदर ०५ रेती घाट तालुकास्तरावर मा. तहसीलदार यांच्या अध्यक्षतेखाली नेमलेल्या व भुवैद्यन्यानिक, म. प्र.नि.म.यांचे प्रतिनिधी, जलसंधारण विभागाचे प्रतिनिधी असलेल्या तालुका तांत्रिक समिती द्वारे ओपन कास्ट पद्धतीने घमेले,पावडे यांच्या साहाय्याने उत्खनन करण्याचे प्रस्तावित केलेले आहे.

पर्यावरण अनुमतीसाठी प्रस्तावित ०५ रेती घाटांची यादी खालील प्रमाणे आहे.

प्रस्तावित ०५ रेती घाटांची यादी खालील प्रमाणे आहे.

						घाटाची	ला.*रु. *खे	ाली. मी ³										
अ .क्र .	तालुका	रेती घाट	गावाचे नाव	नदी/नाला	जवळील गट न.	लांबी	रुंदी	खोली	क्षेत्र हे. मध्ये	रेती ब्रास मध्ये	हौलेज लांबी (मी)	हौलेज रुंदी (मी)	कामगार संख्या	ट्रॅक्टर संख्या	नदी किनारा झाड	हौलेज रोड वृक्षारोपण	पाणी मी ³ /दिवस	पर्यावरण व्यवस्थापन अंदाजे खरच
															वृक्षारोपण			रु. मध्ये
1	लातूर	सलगरा	सलगरा	मांजरा	384,385	170 m	18 m	0.5 m	0.3060	541	900	6	28	2	35	363	1.560	650300.00
2	लातूर	उमरगा	उमरगा	मांजरा	128	160 m	23 m	0.5 m	0.3680	650	790	6	28	2	35	315	1.560	641000.00
3	रेणापुर	आंदळगाव	आंदळगाव	मांजरा	77,94	180 m	20 m	0.5 m	0.3600	636	1200	6	28	2	35	480	1.560	763500.00
4	देवणी	बटनपूर	बटनपूर	मांजरा	48,49,50	210 m	25 m	0.5 m	0.5250	928	870	6	28	2	45	350	1.560	663500.00
5	देवणी	गौडगाव	गौडगाव	मांजरा	83,84	250m	20 m	0.5 m	0.5000	883	740	6	28	2	50	300	1.560	631000.00

• रेतीघाटांसाठी प्राप्त आवश्यक अनुमती/परवानग्या व गोषवारा.

प्रकल्प प्रवर्तक	जिल्हा खनिकर्म अधिकारी लातूर.
प्रकल्प स्थिती	नवीन, प्रस्तावित रेती घाट
उत्खनन करावयाचे खनिज	रेती/वाळू (बांधकाम योग्य)
रेतीघाट प्रस्तावित करणारी समिती	मा. तहसीलदार यांच्या अध्यक्षतेखाली नेमलेल्या व
	भुवैद्यन्यानिक, म.प्र.नि.म. यांचे प्रतिनिधी, जलसंधारण
	विभागाचे प्रतिनिधी असलेल्या तालुका तांत्रिक समिती
ग्रामपंचायत ना हरकत	ग्रामपंचायतींकडून वाळू निर्गमीतीच्या धोरणानुसार प्राप्त
उत्खननाकरिता ठरवून दिलेला कालावधी	दि. १० जुन ते ३० सप्टेंबर पर्यंतचा मानसून कालावधी वगळता
	जास्तीत जास्त १ वर्ष.

• प्रस्तावित उत्खनन पद्धत :

रेती उत्खनन टोपले,पावडे द्वारे मजुरांकरवी करण्याचे प्रस्तावित आहे.

- अ. मातीचे ढिगारा किंवा मातीचे उत्खनन करता येणार नाही.
- ब. रेती उत्खनन टोपले,पावडे द्वारे मजुरांकरवी करण्याचे प्रस्तावित आहे.
- क. उचललेली रेती ट्रॅक्टर द्वारे वाहण्याचे प्रस्तावित आहे.
- ड . ट्रॅक्टर वगळता कोणतीही अवजड व यांत्रिक मशीनरी उपयोगात आणता येणार नाही.

इ. उत्खननाकरिता ठरवून दिलेला कालावधी हा दि. १० जुन ते ३० सप्टेंबर पर्यंतचा मानसून कालावधी वगळता जास्तीत जास्त १ वर्षाकरिता प्रस्तावित आहे.

• वायू प्रदूषण उपाय योजना

अ.	प्रदूषणाचे स्रोत	अपेक्षित परिणाम	व्यवस्थापन योजना
क्र			
१	ट्रान्सपोर्ट	हवा गुणवत्ता /जमिन	•वहन मार्गाचे मजबूती करण
	रोड/रेती वहन	रास्ता मजबूती	• वहन मार्गाची देखभाल
	मार्ग	रस्त्याचा ऱ्हास	• ट्रॅक्टर मध्ये मान्यताप्राप्त क्षमतेनुसार खनिज वहन
			• उत्खनन कालावधी दरम्यान हवा दर्जा तपासणी
२	ट्रक/ट्रॅक्टर	हवा दर्जा /गुणवत्ता	•मान्यता प्राप्त क्षमते पेक्षा ट्रॅक्टर मध्ये खनिज न भरणे
	यांचे चलन		•रेती वाहन करणाऱ्या ट्रॅक्टर ट्रॉलीज टरपोलिन ने वहन
			दरम्यान झाकणे.
			●वाहनांना गती नियंत्रक बसविणे.
			•रेती घाटावर रेती ट्रॅक्टर मध्ये भरताना इंजिन बंद
			ठेवणे.
३	रेती घाट व रेती	उत्खनन प्रक्रिया	• रेतीघाट होलेज मार्गाची वारंवार दुरुस्ती व देखभाल
	घाट मार्ग		•कामगारांना डस्ट मास्क देणे.
			• रेती उत्खनन व वहन दिवसाचं करणे
8	नदी किनाऱ्याचे	नदी किनाऱ्याची झीज	• नदी किनाऱ्यावर झाडे लावणे
	व्यवस्थापन	पूर रेषा व्यवस्थापन	• नदी किनार्याच्या उतारावर हिरवळ(ग्रास) लावणे

• व्यवसाय, आरोग्य व सेवा योजना

१	धूळ कन श्वसन	कामगारांची सुरक्षितता	•कामगारांसाठी पर्यावरण पूरक व सुरक्षित वातावरण
	विषयी	व उत्खनन	तयार करणे.
	व्यवसाय		•असे वातावरण व उपाययोजना अंमल बजावणीसाठी
	सुरक्षितता,		मान्यता प्राप्त निविदाधारक/ठेकेदार उपायोजना करेल.
	आरोग्य व सेवा		•कामगारांना वैय्यक्तिक संरक्षण उपकरने प्रदान
	योजना		करण्याचे प्रस्तावित आहे.
			•कामगारांना आवश्यक प्रशिक्षण देण्याचे प्रस्तावित
			आहे.
			•प्रथोमपचार पेटी, पिण्या योग्य पाणी ,तात्पुरत्या
			निवार्याची सोय करण्याचे प्रस्तावित

• ध्वनी प्रदूषण

- कामगारांना कांन बुचे देण्याचे प्रस्तावित आहे
- ट्रॅक्टर/ट्रक व्यतिरिक्त कोणत्याही ध्वनी प्रदूषण करणाऱ्या मशीनरी प्रतिबंधित आहेत.
- ट्रॅक्टर चे एंजिने रेतीघाटावर रेती भरते वेळेस बंद ठेवण्यात येईल
- कामगारांची आरोग्य विषयक तपासणी करण्यात येईल.
- कामगारांना व अभ्यंगताना वैयक्तिक सरंक्षक उपकरणे देण्यात येईल.

•वाहतूक व्यवस्थापन

- खनिज वाहतूक करणारे वाहन फॉरेस्ट व महसूल विभागाकडे नोंदणीकृत करणे प्रस्तावित आहे.
- अश्या सर्व वाहनाकडे प्रदूषण नियंत्रण प्रमाणपत्र असण्याचे बंधनकारक असेल.
- अशी सर्व वाहने ध्वनी उत्सर्जन व धूळ/इतर उत्सर्जन संबंधी मानक द्वारे उच्च प्रतीच्या देखभाली खाली
 प्रमाणित असतील.
- असे सर्व वाहनचालक वाहतुकी संबंधी नियमांचे पालन करण्यास बध्य असतील.
- अश्या सर्व वाहनांची गती नियंत्रित केलेली असेल.
- क्षमतेपेक्षा जास्त खनिजाचे वाहन करता येणार नाही.
- खनिज वाहन करणाऱ्या वाहनांचे खनिज टरपोलिन ने झाकण्याचे प्रस्तावित आहे.
- इतर रेती ठेकेदारांसोबत समनव्यय साधून रेतीचे वाहन करण्याचे प्रस्तावित आहे जेणेकरून वाहतुकीचा खोळंबा होणार नाही.

•वृक्षारोपण योजना

- मान्सून दरम्यान (दि. १० जून ते ३० सप्टेंबर) नदी किनाऱ्यावर व वाहन मार्गावर झाडे लावण्याचे प्रस्तावित आहे.
- नीम, पिंपळ, करंज, गुलमोहर अशी स्थानिक झाडे लावण्याचे प्रस्तावित आहे.
- मान्य निविदाधारक/रेती ठेकेदार ह्या पर्यावरण व्यवस्थापन योजनेचे टेबल करा. १ अनुसार दिलेल्या
 व्यवस्थापन अंदाजानुसार क्रियान्वयन करण्याचे प्रस्तावित आहे.

लातूर जिल्हा रेती घाट पर्यावरण व्यवस्थापन योजना

• मान्य निविदाधारक /रेती ठेकेदार सादर पर्यावरण व्यवस्थापन योजना क्रियान्वयनाचा अनुपालन अहवाल जिल्हा खनिकर्म अधिकारी , तत्सम तहसीलदार यांना सादर करेल.

 जिल्हा खनिकर्म अधिकारी/तत्सम तहसीलदार हा पर्यावरण व्यवस्थापन योजनेच्या क्रियान्वयनाची वेळोवेळी खात्री करतील व मा. जिल्हा अधिकारी यांच्या अध्यक्षतेखालील समितीला अहवाल वाळू निर्गमीती
 च्या धोरण मध्ये सुचविल्याप्रमाणे सादर करतील.

ENVIRONMENTAL MANAGEMENT PLAN

FOR

SAND GHATS

AT

LATUR DISTRICT

STATE – MAHARASHTRA

Sr. No.	Name of Sand Ghat	Tahsil	Name of River	Nearest Gut No.	Area in Ha	Area in cum.	Available Sand in	Location	
						LxBxD (m ³)	Brass	Latitude	Longitude
1	Salgara	Latur	Manjara	384,385	3060 sqm.	170m x 18 m x 0.50 m	541	18°19' 57.2786"N	76°41' 33.7071"E

PROPONENT

DISTRICT MINING OFFICER, COLLECTOR OFFICE, LATUR

CONSULTANT

ENVIRO TECHNO CONSULT PRIVATE LIMITED

68,MAHAKALI NAGAR-2 NEAR MANEWADA SQUARE NAGPUR 440 024

JUNE 2020

Sr. No.	r. No. Section No. Section Description		Page No.
1	1.0	Introduction to Sand Ghat	4-8
2		Introduction	4
3	2.0	Project Description and Method of Mining	9-15
4	2.0	Project Description	9
5	2.1	Method of Mining	11
6	2.2	Period of Mining	11
7	2.3	Manpower Requirement	13
8	2.4	Amenities	13
9	2.5	Existing & Proposed Land Use Pattern	14
10	2.6	Existing Flora & Fauna	14
11	2.7	Local Geology	14
12	2.8	Mine Closure Plan	14
13	3.0	Baseline Environment ,Anticipated Impacts and Management	16-31
14	3.0	Baseline Air Quality	16
15	3.1	Anticipated Impacts and Management	17
16	3.1.1	Dust Generation and Control	17
17	3.1.2	Impact due to Noise Pollution and its Management	20
18	3.1.3	Impact due to Water Pollution and its Management	20
19	3.1.4	Impact on Land and its Management	21
20	3.1.5	Impact on Socio Economic Environment	22
21	3.1.6	Impact on Ground Water Level of Surrounding Area	23
22	3.1.7	Sand Replenishment Studies	23
23	3.1.8	Land use pattern in the buffer zone	27
24	3.1.9	Biological Environment	29
25	3.1.10	Socio economic Environment	31
26	3.1.11	Occupational Health	31

27	3.1.12	Final Mine Closure Plan	31
28	4.0	Implementation, Monitoring & Budgeting to implement	32-38
29	4.1	Environmental Management Plan	32
30	4.1.1	Air Quality Management	32
31	4.1.1.1	Controlling Dust Levels	32
32	4.1.2	Noise Pollution and Ground Vibrations	34
33	4.1.2.1	Noise Pollution Control	34
34	4.1.3	Traffic Management	34
35	4.1.4	Water Quality Management	35
36	4.1.4.1	Water Pollution Control Measures	35
37	4.1.5	Implementation of Final Mine Closure Plan	35
38	4.1.6	Plantation program	36
39	4.1.7	Occupational Health and Safety Management	36
40	4.2	Monitoring of Implementation of Environmental Management Plan with Budget	37

Section 1.0 : Introduction to Sand Ghat

1.0 Introduction :

District Collector, Latur intends to auction sand ghats and appointed District Mining Officer Latur as project proponent as per sand mining guidelines dated 03.09.2019 Total 5 sand ghats were identified by Taluka level Technical Committee chaired by Tahsildar and Dy. Engineer Irrigation, Junior Geologist, Directorate of Geology and Mining, Junior Geologist G.S.D.A., representative of Maharashtra Pollution Control Board. Out of 55 sand ghats surveyed by Taluka level technical committee as per procedure defined in Sand Auction Rules 2019 dated 3.09.2019. Explored 5 sand spots out of surveyed 55 found feasible for sand scooping. Revenue of Rs 42.56 Lakhs is expected from the auction of these sand ghats.

Salgara sand ghat proposed (over river Manjara) in Latur taluka is one of the two sand ghats proposed to cater infrastructural requirement of sand in the tahsil of Latur and adjoining areas of other talukas. All five sand ghats are on Manjara river. Details of Latur taluka Sand Ghat is as below

Table 1.0 Details of Sand Ghat :

Sr.	Name of	Tahsil	Name of	Nearest Gut	Area	Area in cum.	Available	Location	
No.	Sand Ghat		River	No.	in Ha		Sand in		
						LxBxD (m ³)	Brass	Latitude	Longitude
1	Salgara	Latur	Manjara	384,385	3060 sqm.	170m x 18 m x 0.50 m	541	18°19' 57.2786"N	76°41' 33.7071"E

Table 2.0 All corner Coordinates of Sand Ghat :

Sr. No.	Latitude	Longitude
BP-1	18°19' 57.2786"N	76°41' 33.7071"E
BP-2	18°19' 56.7791"N	76°41' 33.3874"E
BP-3	18°19' 58.4819"N	76°41' 30.4702"E
BP-4	18°19' 59.2319"N	76°41' 28.2332"E
BP-5	18°19' 59.7843"N	76°41' 28.4363"E
BP-6	18°19' 59.0343"N	76°41' 30.6992"E

SI. No.	Areas	
1.00		Distance in kilometer / Details
1	Distance of project site from nearest rail or road bridge over the concerned River, Rivulet, Nallah etc.	Bridge on Manjra river -1.79 km NW
2	Distance from infrastructural facilities	Latur- 14 Km NW
	Railway line	12.25 km NW
	National Highway	NH204-10.9 Km NW
	State Highway	SH145 – 2.745 Km SW
	Major District Road	Bokangaon Bindgihal Road– 0.527 Km E
	Any Other Road	Vil Rd-0.420km NE
	Electric transmission line pole or tower	15 km
	Canal or check dam or reservoirs or lake or ponds	Check dam - 2.084 Km NW
	In-take for drinking water pump house	2.084 Km NW
	Intake for Irrigation canal pumps	
3	Areas protected under international conventions, national or local legislation for their ecological, landscape, cultural or other related value	2.084 Km NW
4	Areas which are important or sensitive for ecological reasons - Wetlands,	No wetland is notified in district,
	watercourses or other water bodies, coastal zone, biospheres, mountains, forests	Manjra river, Biosphere -Pachmadi 305 km N Mountain- Balaghat Range
5	Areas used by protected, important or sensitive species of flora or fauna for breeding, nesting, foraging, resting, over wintering, migration	
6	Inland, coastal, marine or underground waters	Manjra river , Coastal Area -400 Km West, Marine Water -490 Km West
7	State, National boundaries	Karnataka-32 Km SE
8	Routes or facilities used by the public for access to recreation or other tourist, pilgrim areas	
9	Defence installations	
10	Densely populated or built-up area, distance from nearest human habitation	Salgara (Bu.) – 0.312 Km E
11	Areas occupied by sensitive man-made land uses (hospitals, schools, places of worship, community facilities)	Latur- 14 Km NW

Table 3.0 Environmental Sensitivity of Sand Ghat :

12	Areas containing important, high quality or scarce resources (ground water resources, surface resources, forestry, agriculture, fisheries, tourism,minerals)	Manjra river ,
13	Areas already subjected to pollution or environmental damage. (those where existing legal environmental standards are exceeded)	Not within 5 km study area
14	Areas susceptible to natural hazard which could cause the project to present environmental problems (earthquakes, subsidence, landslides, erosion, flooding or extreme or adverse climatic conditions)	Though Latur is under Seismic zone III, it is mentioned as high risk zone as per pervious earthquake record by Govt. of India
15	Is proposed mining site located over or near fissure / fracture for ground water recharge	Not within 5 km study area
16	 Whether the proposal involves approval or clearance under the following Regulations or Acts, namely:- (a) The Forest (Conservation) Act, 1980; (b) The Wildlife (Protection) Act, 1972; (c) The Coastal Regulation Zone Notification, 2011. If yes, details of the same and their status to be given. 	Not within 5 km study area
17	Forest land involved (hectares)	No
18	 Whether there is any litigation pending against the project and/or land in which the project is propose to be set up? (a) Name of the Court (b) Case No. (c) Orders or directions of the Court, if any, and its relevance with the proposed project. 	No

Table 4.0 Status of Statutory Clearances for Sand Ghat

2.1	Name of Sand Mine (Ghat)	Salgara Sand Ghat Tq. Latur Dist. Latur				
2.2	Name & Address of Allottee	District Mining Officer Latur / Succesful Bidder Latur District,				
		Latur				
2.3	Status of the lease	New, Individual/ Project Proponent/Succesful Bidder for				
		auction of sand ghat by District Collector Latur.				
2.4	Mineral for which lessee	Ordinary Sand for Construction purpose				
	intends to mine					
2.5	Name & Address of the	Taluka level Technical Committee chaired by Tahsildar and				
	Prospecting Agency	Dy. Engineer Irrigation, Junior Geologist, Directorate of				
		Geology and Mining, Junior Geologist G.S.D.A.,				
		representative of Maharashtra Pollution Control Board.				
2.6	Mining Plan Approval	STC-10/2020(MP Sand/123 dated 22.06.2020				
2.7	Grampanchayat NOC	Received from Gramsabha as per public consultation procedure				

		defined in sand mining guidelines of Maharashtra State dated 03.09.2019.
2.8	Plan Period for Activity	Up to one year from the date of allotment of sand ghat or up to scooping of Allotted/Permitted quantity mined out, whichever is earlier excluding stipulated monsoon period between 10 June -30 June

Google Image for Sand Ghat (600 m Area) :



Figure -1 : Google Image

Proposed Approach Road for Sand Ghat on Google Image

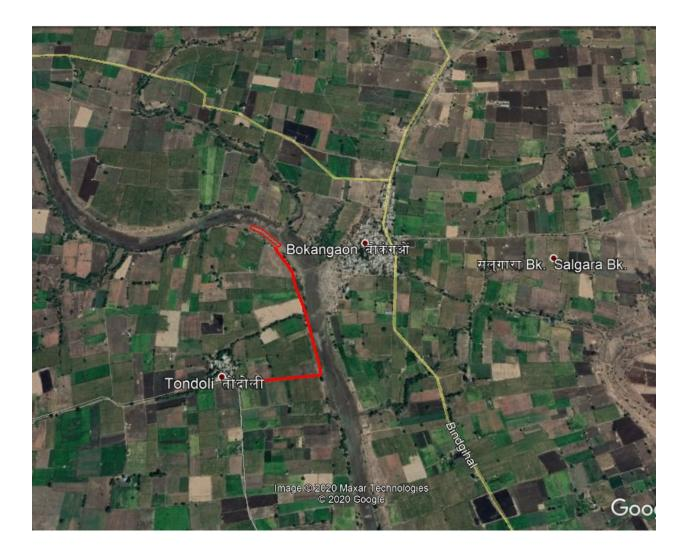


Figure -2 : Approach Road on Google Image

Approach road available over pandan rd of 0.90Km connecting Tondoli rd.

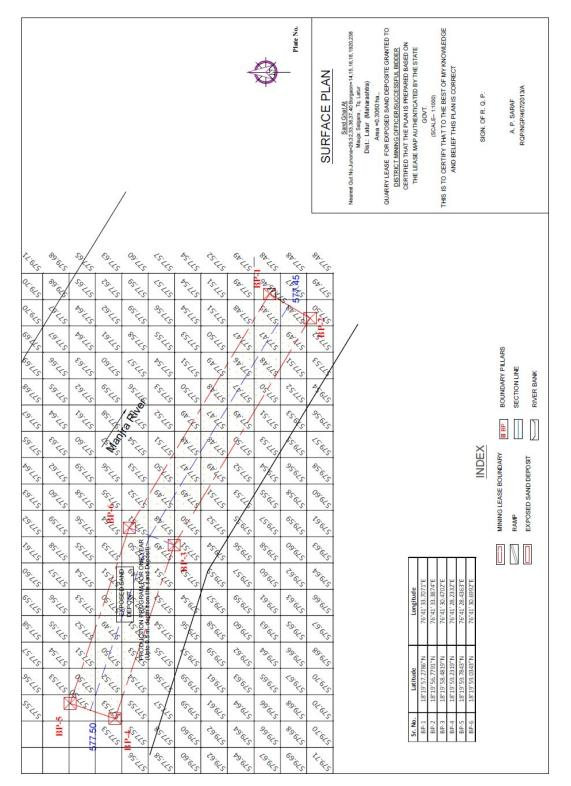
Section 2.0 : Project Description and Method of Mining

2.0 Project Description :

Need for the project: The sand ghat area has been selected in view of its existing demand for Building Grade sand for the area in and around Latur Tahsil. District Mining Officer Latur has proposed for the production of 3638 Brass of sand by proposing to follow a systematic mining process with respect to the market scenario. The individual sand reserve at the ghats as per GSDA survey is as under.

Sr.	Name of	Tahsil	Name of	Nearest Gut No.	Area in	Area in cum.	Available	Location	
No.	Sand Ghat		River		На	LxBxD (m ³)	Sand in Brass	Latitude	Longitude
							DI d 33	Latitude	Longitude
1	Salgara	Latur	Manjara	384,385	3060	170m x 18 m x 0.50	541	18°19'	76°41'
					sqm.	m			33.7071"E
	Saigara	Latui	ivialijala	564,565			541	18°19' 57.2786"N	

Surface Plan for Salgara Sand Ghat:



2.1 Method of Mining :

The mining will be manual opencast mining method of scooping using simple tool like spade/pawdas.

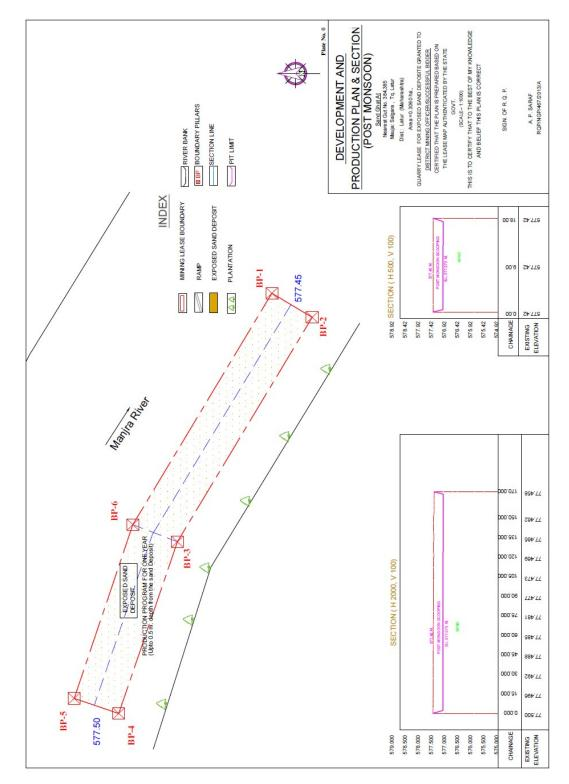
- a. Over burden/Soil Removal: No overburden/Soil is anticipated.
- b. Scooping of Sand /Loading The ordinary sand will be loaded manually by labours.
- c. Hauling Ordinary sand is transported through tractors /trucks with permissible quantity.
- d. No machinery will be utilized.

2.2 Period of Mining :

Period	Area x Depth (cu.m.)
Up to one year from the date of allotment of sand	170m x 18 m x 0.50 m
ghat or up to scooping of Allotted/Permitted	
quantity mined out, whichever is earlier excluding	
stipulated monsoon period between 10 June -30	
September of the calendar year and the rainy days	

Appearance of Sand Ghat





Production Plan for Salgara Sand Ghat :

2.3 Manpower Requirement

Sr.	Category	Nos.
No.		
1	Mining Supervisor	3
2	Tractor Drivers and Helpers	10
3	Mining Labors	5
4	Ramp Maintenance	5
6	Support Staff/Labors	5
	Total	28

About 28 labors are required to carry out the scooping activity.

2.4 Amenities :

The site services will be provided by allottee/Successful Bidder, Office, First Aid and Rest Shelters will be temporarily constructed 20m away from the bank of river.

Facility of mobile toilet with water tank of 250 ltr. will be provided at 150m away from river bank. Arrangement for periodic disposal of collection tank of mobile toilet will be ensured or otherwise toilet will be acquired on rent for workers. Sewage will be disposed off by handing over to Municipal/authorized Sewage treatment agency.

Requirement of Water for Dust Suppression & Domestic Purposes

Total water requirement for various activities during sand scooping is estimated as 1.560m³/day per sand ghat. The water will be required for dust suppression, plantation, domestic use. The activity-wise break up of the total water requirement is given below:

Purpose	Qty Required m ³ /day	
Dust suppression/ Plantation	1.0	
Domestic Use	0.560	
Total	1.560	

Water will be sourced from Grampanchayat Borewells on payment per litre cost basis. Drinking water will be provided from RO water suppliers.

2.5 Existing & Proposed Land Use Pattern :

Area	Existing Land Use	Proposed Land Use
	sq. m.	sq. m.
Area under pits	00	3060
Area under dumps	00	00
Undisturbed Area	3060	00
Area under Roads	00	00
Area under Plantation	00	00
Area under Storage	00	00
Area under Office, etc.	00	00

2.6 Existing Flora & Fauna :

Local varieties of bushes like dhavda, neem,tarota observed in the area. Mainly agricultural activity observed for Jowar, patches of toor. Natural fauna like fishes observed in the course of water stream during the monsoon period. Mice,rabbits, lizards etc found in the nearby farms find during survey whereas no endangered wild life observed. No turtle nesting observed or recorded during the survey and on records.

2.7 Local Geology :

Applied area for sand extraction is covered by dark basalt and which has been derived/ transported from black basalt of surrounding flat and well tilled area. The sand of the applied area is found to be underlain by dark basalt of the river bed.

2.8 Mine Closure Plan :

Sand scooping is permitted for one year from the date of auction excluding monsoon period between 10th June-30th September policy dated 03.09.2019 of Govt. of Maharashtra only. Before surrender of Sand Ghat to District Authority, mine closure is proposed which will help to replenish the sand during the monsoon period when there will be live flow of water in the river channel.

Guidelines As per Indian Bureau Of Mines for Final Mine Closure of Sand Ghat:

Mineral is replenish able during each monsoon. No manual reclamation is proposed. Method of SandTraps Emplace Gabions (1m height) at 200 m intervals to function as sand traps during final closure of Mine is proposed as per Sand Mining Guidelines of IBM vide letter 296/7/2000/MRC dated 16May 2011.

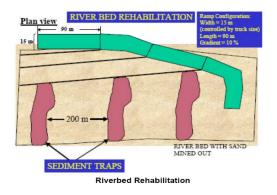


Figure -3

Final Closure Action Plan for Sand Ghat

(1) Leave the area from which the sand has been extracted leveled and free of any foreign debris or materials.

(2) Re-vegetate indigenous plants which were removed from areas for the mining of sand as far as is reasonably practical.

(3) Plant trees along the riverbanks with no or minimal vegetation, irrespective of signs of erosion or not (ensure that species selected are indigenous species).

(4) The surface of stockpile and sand processing areas outside the riverbed to be scarified to a depth of 500 mm, graded evenly and the topsoil previously stored, returned to its original depth over the area.

(5) Prepare the area in such a way as to stimulate / ensure the re-growth of vegetation.

(6) Prepare Sand Traps Emplace gabions (1 m height) at 200 m intervals to functions as sand traps. Boulders dug out during mining should be used for this purpose. Gabions would have to be placed at one kilometer (at the maximum) intervals on the mined out areas. The shorter gabion intervals would induce faster rehabilitation. Gabions are preferred over concrete because they would allow water to flow through, are a more natural solution. Also additional gabions can be easily laid to increase the trap height. Figure-3 is a drawing that illustrates river bed rehabilitation.

(7) Any access routes, especially if they are not beneficial to the local community would need to be ploughed and replanted with native species.

(8) Close and restore river bank where access ramps have been restored. Ensure river channel is not obstructed and that repaired bank is adequately fortified.

Section 3.0 : Anticipated Impacts and Management

3.1 Anticipated Impacts and Management

The impacts envisaged due to mining activity are evaluated based on various factors. The emission inventory of the pollutants is as follows, the main air pollutant would be dust or particulate matter generated by handling and transportation of ore. The persons employed at the above areas are likely to get lung related diseases like silicosis, after prolonged exposure to the sand particles without protective measures. But the impact of mining operations on air quality is negligible as mining involved is only scooping of sand deposits from the river bed manually and not at large scale.

3.1.1 Dust Generation and Control

There is mere possibility of dust generation due to the proposed scooping of Building Grade sand from river bed manually. There is a possibility of dust generation due to the frequent movement of public transport vehicles and tippers carrying the Building grade sand on haulage & transport road. The envisaged production of Building Grade Sand during the plan period is only 541 Brass/annum from the proposed sand ghat.

 Incremental GLC is predicted using USEPA equation considering pollution sources like transportation and mining and modeled using AERMOD-ISCST-3 model

Sr. No.	Activity	Emission Factor Kg/T
1	Loading & Transportation	@0.0005 Kg/T

Area Source Emission Factor Considered

Refer Chapter -11 19.2 of EPA emission manual.

Being all the sand ghats are nearby and on one stretch of river, average scooping is considered for prediction of incremental ground level concentration. Average production is calculated as 17 Tonnes/Sand Ghat/day for 260 operational days.

Area Source Emission-Production and Development

Description	Statistics
Quantity ,TPA	4286 TPA
Operational Days per Year	260 Days
Lead (m)	900 m

Predicted Emission

Activity	Emission rate gm/sec
Transportation	0.024808356
Total	0.024808356

#Emission factor computed on wind speed of 1 m/sec, moisture 10% & Silt content 15 %

Accordingly Maximum incremental GLC is predicted as 0.5418µgm/cum.

Predicted Ground Level Concentrations due to Scooping of Sand is summarized as :

	Sr. No.	Name of Village	Tahsil	Name of River	Predicted incremental GLC in terms of PM ₁₀
ĺ	1	Salgara	Latur	Manjara	0.5418 µgm/cum

Predicted levels of PM₁₀were found to be within permissible limits as per NAAQ standards. In order to mitigate fugitive dust emissions and other air emissions from the project activities, the following measures are proposed to be adopted.

 The mining haulage area will be wetted by water spraying and two 1 KL mobile sprinklers

- To avoid fugitive dust emissions at the time of Screening activity, Sand screening activity will be carried so as to prevent spreading of dust.
- Effective dust suppression arrangements will be made at the ground level sand bunkers at the mines.
- Sand is transported by road through trucks. The sand will be in wet condition however if dry sand is being transported it will be wetted after loading in to the truck and shall be covered by tarpaulin sheets.

To minimize the vehicular pollution from the sand transporting vehicles, the following conditions are insisted to permit the vehicles of the transporters:

- The vehicles should be with good engine condition and should maintain pollution control certificate issued by appropriate authorities.
- Regular maintenance of transport vehicles and monitoring of vehicular emission levels at periodical intervals.
- Ambient Air quality Monitoring will be carried out at four stations on fortnightly basis to assess the air quality in and around the project for taking necessary control measures.
- Green belt development along the access roads at mine premises and near the sand mining site

3.1.2 Impact due to Noise Pollution and its Management

Noise environment in this project will be affected only by the equipment at the site and vehicular transportation. Since mining is done manually, increase in noise levels is marginal and only due to transport activities.

In order to mitigate noise generation from the project activities, the following mitigation measures are proposed:

Since the noise generating is only through movement of vehicles, strict compliance to periodical maintenance of the vehicle conditions will be insisted.

Noise monitoring at the work places shall be carried out on fortnightly basis to ensure the compliance.

3.1.3 Impact due to Water Pollution and its Management

As the project activity is carried out in the meandering part of the river bed, none of the project activities will affect the water environment. Sand is in exposed stage to scoop out and away from the river stream. In this project, it is not proposed to divert or truncate any stream. In the lean months, the proposed sand mining will not expose the base flow of the river and hence there will not be any adverse impact on surface hydrology and ground water regime due to this project. As per the Government recommendations the sand in riverbed will be extracted up to 0.5-0.7 m depth only.

Thus, the project activities will not have any adverse effect on the physical components of the environment and therefore may not have any effect on the recharge of ground waters or affect the water quality.

In order to ensure that the project activities shall not affect the Water environment, the following measures will be taken up:

- Mining is avoided during the monsoon season and at the time of floods. This will help in replenishment of sand in the river bed.
- Mining below subterranean water level will be avoided as safe guard against environmental contamination and over exploitation of resources.
- River stream will not be diverted to form in active channels.
- Ground water levels will be monitored regularly in and around sand mining project.
- Mining schedule is synchronized with the river flow direction and the gradient of the land.
- Mining at the concave side of the river channel will be avoided to prevent bank erosion.
- Meandering segment of river will be selected for mining in such a way to avoid natural eroding banks and to promote mining on naturally building meander components.

- Mining depth shall be maintained as per the guidelines and rules of Sand Mining Policy dated 03.09.2019 and recommendations of M.S.. State Ground Water Department for extraction of sand during the lease period.
- Water Quality Monitoring for the ground waters, river water and other surface waters shall be carried out seasonally to ensure that the water quality is not affected by the project activities.

Mitigation Measures to improve River Health (Manjara River)

- Municipal authorities must arrest their solid, liquid discharge at their own treatment facilities and should avoid these hazardous matters to drain in to river.
- Awareness campaign in the local people must be floated implement river management.

3.1.4 Impact on Land and its Management

Movements of vehicles sometimes cause problems to agricultural land, human habitations, noise and movement of public and also cause traffic hazards. The impacts include damage of river bank due to access ramps to river bed, soil erosion, micro disturbance to ground water, possible inducement of changed river course, contamination of sand aquifer water due to ponding. However there may not be any direct impact on soil quality of the area as the scooping activity is restricted to exposed sand ghat keeping at safe distance of 20m from bank of the river.

Proposed Mitigation Measures

- Minimum number of access roads to river bed for which cutting of river banks will be avoided and ramps are to be maintained. Access points to the river bed will be decided basing on least steepness of river bank and least human activity.
- Haulage roads parallel to the river bank and roads connecting access to river bed will be made away from bank, preferably 25 m away.

- Mining at the concave side of the river channel should be avoided to prevent bank erosion. Similarly, meandering segment of a river to be selected for mining in such a way so as to avoid natural eroding of banks
- Care will be taken to ensure that ponding is not formed in the river bed.
- Access roads from public roads and up to river bank will be aligned in such a way that it would cause least environmental damage.
- Green belt will be developed along the access roads near the sand mining site. While selecting the plant species, preference will be given for planting native species of the area.
- Villagers will be encouraged in the plantation activities by means of social forestry.

3.1.5 Impact on Socio Economic Environment

The project activities shall not have any adverse impacts on any of the common property resources of the village communities, as the sand mine lease area is not being used for any purpose by any section of the society in this region. Also the proposed sand ghat is away from public utilities like bridges, water supply schemes etc. There is no R & R involvement in this project. There is no land acquisition in this project.

The Project is expected to yield a positive impact on the socio-economic environment. It helps sustain the development of this area including further development of infrastructure facilities.

3.1.6 Impact on Ground Water Level of Surrounding Area

Scooping of sand beyond the proposed scooping depth may deplete the ground water level of the area. Hence the maximum scoopable depth of sand is restricted keeping sand bed of 2m. The scoopable limit of Sand for proposed Salgara sand ghat is 0.5m keeping 2.0m bed depth of sand. Total Sand depth available is 2.5m.

Survey Committee includes member from GSDA, Latur and approved the depth by monitoring impact of proposed scooping of sand on ground water levels of the area.

22

3.1.7 Sand Replenishment Studies

Physical monitoring requirements of sand extraction activities should include surveyed channel cross-sections, longitudinal profiles, bed material measurements, geomorphic maps, and discharge and sediment transport measurements.

In addition to local monitoring for replenishment at specific mining sites, monitoring of the entire reach will provide information on the cumulative response of the system to sand extraction.

Because the elevation of the bed of the channel is variable from year to year, a reach-based approach to monitoring will provide a larger context for site-specific changes.

If long-term monitoring data show that there is a reach-scale trend of bed lowering the extraction could be limited.

Sand Replenishment

Physical monitoring requirements of sand extraction activities should include surveyed channel cross-sections, longitudinal profiles, bed material measurements, geomorphic maps, and discharge and sediment transport measurements.

In addition to local monitoring for replenishment at specific mining sites, monitoring of the entire reach will provide information on the cumulative response of the system to sand extraction.

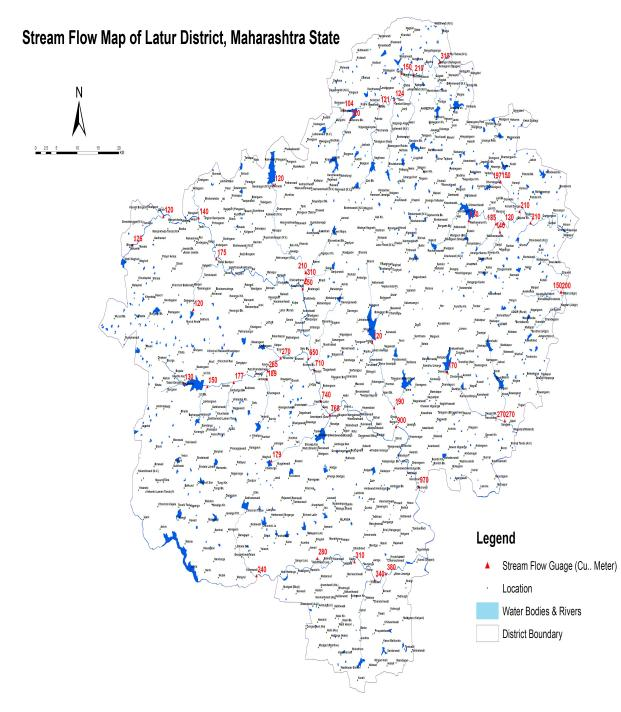
Because the elevation of the bed of the channel is variable from year to year, a reach-based approach to monitoring will provide a larger context for site-specific changes.

If long-term monitoring data show that there is a reach-scale trend of bed lowering the extraction could be limited.

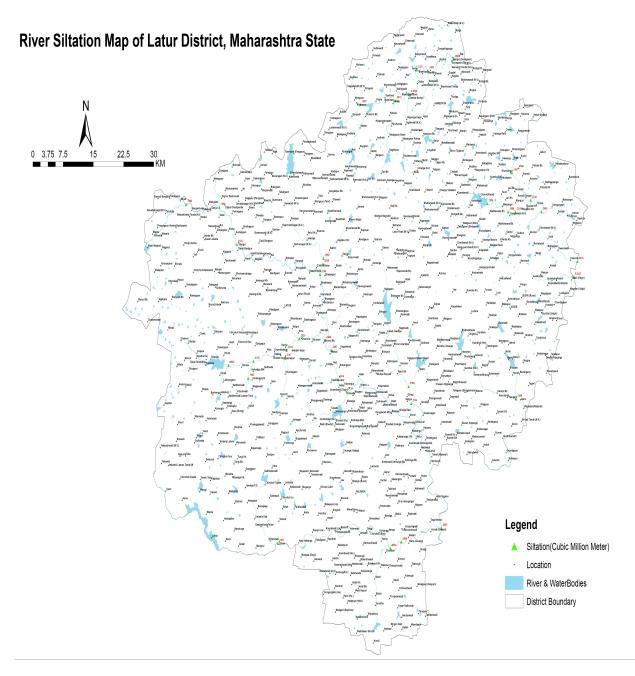
A concurrent type cup flow meter with fish weight of 10 kg with auto data logger is used to record the stream flow velocity.

A Punjab type silt sampler was used to collect the surface water sample for measuring the silt. Silt sample is calibrated to collect surface water sample of 1 ltr. with required arrangements to collect the surface water. Data is interpreted as below

23



cum/minute



Siltation is mapped for the rivers using slope –discharge-silt formula as below

[#]In Million Cum

Comparing theoretical methods with this year, last Year deposition

Sand Replenishment is tabulated as

Name of Sand Ghat	Method		
	Theoretical	Last Year	This Year Deposition
	in m ³	Deposition	in m ³
		in m ³	
Salgara	570	1799	1531

Management plan for replenishment of sand ghat

At the end of mining activity, large boulders removed during the scooping of sand will be arranged in the extracted area as per procedure depicted in approved mining plan and para 2.7 of this document. This will enable to replenish the sand ghat during the monsoon period.

3.1.8 Land use pattern in the buffer zone

The land use of the 5 kms radius study area is studied by analyzing the available secondary data like SOI Toposheet, field visits etc. Most of the lands are around the river body are agricultural lands. The major activity in the buffer zone is mainly agriculture. Agriculture is the main profession of people in the study area with nearly 2/3rd of the population engaged in one or the other form of agriculture.

Anticipated Impacts

As far as impact on the land use pattern is concerned, the buffer zone will not be affected as the mining operations are totally confined to the core zone.

Dump yards are not proposed as no waste is generated. The Building Grade sand mined will be temporarily stacked in a non mineralized area of the river bed. The proposed activity of sand mining is not envisaged to cause any impacts on the topography or the water drainage pattern as the excavation carried out is only manual scooping of Building Grade sand from the river bed.

The impact on soil quality is not likely to be more intensive than the present status and hence

degradation although inevitable, is not likely to affect soil quality. The loss of the fertile soil from the agricultural lands lying along side the river bank are observed during the floods due to differential lateral deposition of sand on the land surface.

As the proposed mining of Building Gradesand from the river bed is only during the pre monsoon season of the year, river erosion is not foreseen and hence control measures are not proposed. However as a preventive measure afforestation in terms of herbs and shrubs are proposed all around the lease area.

Ground water pollution is not envisaged as the proposed activity is not generating any kind of waste such that there can be seepage of pollutants to cause any impacts.

The mining activity proposed is a manual scooping of Building Gradesand and hence no impact is envisaged on the local biodiversity.

Since no agricultural or common property lands are involved in the proposed activity action plan for abatement and compensation for the same is not proposed.

Proposed Mitigation Measures

Since the project site is a river bank mining activities will not have any major impact and since the deposits are replenished naturally. No reclamation is proposed. The proponent will plan to plant saplings every year to enrich the existing biodiversity. Local varieties available will be suitably planted so that bio-diversity is further enriched.

Avenue plantation are proposed to be carried out all along the roads connecting the mine site; the lessee has proposed to carry out plantations on either side of the village roads as a social responsibility towards the community in restoring the ecological balance in the surrounding area.

A green belt shall be developed by planting a suitable combination of trees which can grow fast and also reduce the noise levels from aesthetic point of view which will also have a positive impact.

To prevent the sand deposition on the agricultural lands various preventive measures like planting bushes all along the river bank which have extensive root system will be carried out. They will act as a barrier preventing the sand from depositing on the lands thus preserving its fertility.

27

3.1.9 Biological Environment

Baseline Status

The general observation shows moderate green cover and agricultural lands in the buffer zone. Ecological survey was carried out by field visits in the study area of 5kms radius to observe the species and to assess the status of dominance, density, frequency, abundance, etc. Besides, personal enquiries & discussion with local people and forest department officials were also conducted to get a fair idea of the existing ecological status.

Biodiversity: In the buffer zone area common varieties of crops like Soyabean, jowar,toor are seen. No floral species, which are rare or of medicinal variety have been observed in the study area. The fauna found in the area are of common variety and no endangered species are found in the study area. There are no National Parks, Sanctuary or a Biosphere Reserve within 10 kms radial distance from the mining area.

Aquatic flora and fauna: In order to study the aquatic flora and fauna of River, water samples were collected from the selected locations of the river course and were analyzed. The river harbors a variety of fishes from rohu, sipnas, wagur, chhachya, kathla and zinga, etc. It is observed that there no fauna dependant on the river bed or area nearest for its nesting The river also cradles various species of aquatic flora.

Anticipated Impacts

There is no loss of forest resources like medicinal plants, endangered & rare species as no deforestation takes place since mining is done on the banks of a river.

There will be no impact on the terrestrial biodiversity as there is no air & noise pollution due to the proposed mining activity.

Since there is no pollution of the river water due to the proposed activity the aquatic biodiversity is not affected & hence no mitigation measures are suggested. There will be no habitat fragmentation or blocking of migratory corridors as the proposed mining.

Proposed Mitigation Measures

Mitigative measures proposed are in terms of afforestation over the mined out areas. Delineation of the same will be carried out as the mining activity proceeds. It is proposed to

28

have a green belt along the bank. For which appropriate species of plants that suits the geoclimatic conditions are selected. The species selected have deep roots, fast growth and optimum penetrability to withstand the wind shall be selected, which otherwise will act as wind tunnels.

Since the project site is a river bank, mining activities will not have any major impact and since the deposits are replenished naturally no reclamation is proposed.

Afforestation

The afforestation is proposed all along the river bank for the proposed plan period, every year it is proposed to afforest saplings along the bank as per EMP. Avenue plantation will also be undertaken in a phased manner over the next 4 months . Villagers will be involved for all the afforestation activities. Care shall be taken for the protection and growth of these saplings for better survival.

As there is no proposal for deforestation, compensatory afforestation is not envisaged. But afforestation in terms of a social responsibility towards a better environment with economically beneficial plantation is proposed to be grown. A green belt i.e. varieties of herbs & shrubs all along the cultivable area of the river banks is proposed thus creating a better biotic environment.

For afforestation the species to be planted are considered keeping in view the following conditions:

Adaptation to the geo-climatic conditions of the area .

A mix of oblong and conical canopies (hts ranging 4m – 20m) Preferably evergreen trees. The species that have history of good survival and growth under similar site conditions are preferably selected.

Avenue plantation are proposed to be carried out all along the roads connecting the mine site; the lessee has proposed to carry out plantations on either side of the village roads considering it has a social responsibility towards the community in restoring the ecological balance in the surrounding area. Based on the above Neem, Peepal, Gulmohar will be planted.

3.1.10 Socio economic Environment

Baseline Environment

Socio-economic study is an integral part of the environmental study; existing as well as upcoming sand scooping will have both adverse & beneficial impacts on the environment.

It is revealed that the proposed area is well connected to the nearby major towns and cities,

the public services and utilities like Medical facilities, Electricity, Drinking water requirement.

Transportation & communication etc need to be organized for ready availability.

The basic socioeconomic needs of villages are fulfilled at large from the 25 % of royalty collected from village sand ghat. These funds are available in the District Mineral Foundation specifically for village road development, drinking water scheme to fulfill socio economic upliftment.

3.1.11 Occupational Health

Baseline Status

There is no remarkable environmental pollution due to the proposed mining as it is proposed to be a manual mining/scooping of Building Gradesand on the banks of River Manjara. Hence there will be no major occupational health hazards.

Medical & Health Facilities

First-aid facility is to be provided at the mines. The proponent will further provide related safety equipments & facilities at the proposed mine site. Medical checkups, pathological tests and medicines will be provided to all employees. Each person being employed in the mine will undergo initial medical examination with periodical examinations till they are employed at the mines.

3.1.12 Final Mine Closure Plan

At the end of mining activity, large boulders removed during the scooping of sand will be arranged in the extracted area as per procedure depicted in approved mining plan and para 2.7 of this document. This will enable to replenish the sand ghat during the monsoon period.

Section 4.0 : Implementation, Monitoring & Budgeting to implement

4.1 Environmental Management Plan

Reference to section 3.0 regarding baseline data and probable impacts and mitigation measures, the Environmental Management Plan is implemented by the Sand Ghat Allottee/ Successful Bidder. A budgetary provision of Rs 5.98 lakhs is earmarked to implement the Environment Management Plan.

4.1.1 Air Quality Management

4.1.1.1 Controlling Dust Levels

Dust is the major pollutant generated from the mining operations. Dust would be generated during mining, handling and transportation of the material. The maximum predicted value of increase in PM_{10} due to proposed mining operation would be about $0.5418\mu g/m^3$. This concentration will be observed within the Sand Ghat area. The concentration was found to reduce to a value of $0.01 \ \mu g/m^3$ at a distance of about 1.0 km from the mining lease boundary. The impact of mining operation would be negligible beyond 1.0 km. The environmental control measures, proposed to control the fugitive dust released during the Sand scooping/ mining are given below:

MINES

- Dust masks will be provided to the workers exposed .
- Afforestation along the river bank and along the village road
- Periodic health check up for the workers shall be done
- Maintenance of plantation of wide leaf trees along river bank and tall grass along slope of river bank .
- Water tankers with spraying arrangement will be used for regular water sprinkling on village roads to ensure effective dust suppression due to transportation
 RAMP
- Ramp will be maintained regularly
- Speed limits will be prescribed for transport vehicle
- Periodic maintenance of the tractor used for transport shall be done to reduce smoke emissions
- Over filling of tractors is avoided and thus spillage on the ramp/ roads is restricted

- Sand carrying trucks will be effectively covered by tarpaulin to avoid escape of fines to the ambient air.
- No vehicle with its engine will be allow to keep idle to reduce pollutant levels and conserve riverine health.

S. No	Impact Source	Impact	Control measure
1	Transport Road	On Air Quality On Land / Rd stability/ Rd degradation	 Compaction, gradation and drainage on both sides & development of green belts Proper maintenance. Regular water spraying. Avoiding over filling of tractor and consequent spillage on the roads Air quality will be monitoring at impacted village.
2	Truck/ Tractor Movement	Air Quality	 No overloading of trucks. Sand carrying trucks will be effectively covered by tarpaulin to avoid escape of fines to the atmosphere. Enforcing speed limit. Regular monitoring of the exhaust fumes. No Engine of tractor/truck will be kept on during the filling. If possible entry be restricted to river bed
3	Ramp and Sand Reach	Mining Operations	 Regular ramp Inspection and Ramp maintenance Provision of dusk masks. Mining will be done during day time between fixed hours only.
4	Bank Management	Bank Erosion/ Flood Plain management	 Green belt along bank Plantation of wide leaf tall trees on banks and grass along slanting portion of bank.

A summary of air pollution control measures is given below:

5	Occupational Health & Safety	Safety of Workers and Mining Operations	 Providing a working environment that is conducive to safety & health
	Measures to Control Dust Inhalation		• The management of occupational safety & health is the prime responsibility of mine owner.

	Provision of necessary personal protective equipments
	• Ensuring employees at all levels receive appropriate training and are competent to carry out their duties and responsibilities
	• Provision of First Aid and Drinking Water, Temporary rest Room

4.1.2 Noise Pollution and Ground Vibrations

As no blasting is involved ground vibrations will not be measured.

Source	Туре	Intensity, dB(A)	Proposed control
Transportation through village roads		Highway model -62.8 L _{eq}	Avenue plantation,Speed breakers

4.1.2.1 Noise Pollution Control

The following noise control measures will be provided in the proposed crushing and screening plant.

- In addition, personnel working near high noise level generating sources will be provided with ear muffs
- No equipment generating Noise excluding tractor/truck will be permitted.
- No tractor engine will be kept idle.
- Conduct periodic audiometric tests for employees working close to high noise generating areas such as compressors, the loading and unloading sections, etc
- Provision of PPE's will be made and their proper usage will be ensured for hearing protection of the workers as well as visitors.

4.1.3 Traffic Management

The impacts of increase in traffic load from the proposed mine will be reduced by proper planning and implementation of the strict traffic guidelines. The following measures will be adopted to minimize the impacts of the increase in traffic density.

- Feasibility of alternative mode of transport avoiding village.
- The mineral transporting vehicles will be registered with the forest department/revenue department and only registered vehicles will be used for mineral transport.
- The PUC certificate for exhaust emissions for all the transport vehicles will be made mandatory.
- All the vehicles will be properly maintained to control emissions and noise generation.
- Drivers of all the vehicles will strictly follow traffic rules.
- Speeds of the mineral transport vehicles will be regulated.
- Overloading of the trucks/tractors will not be allowed
- The mineral transporting trucks/tractors will be properly covered with tarpaulin to avoid fugitive emissions.
- Batch transport system will be adopted in consultation with the other sand ghat operators in the area to avoid excess traffic at a time on the road.
- Mineral transportation will be done only during day time only.
- Strict action will be taken against any driver, who do not comply the traffic rules.

4.1.4 Water Quality Management

4.1.4.1 Water Pollution Control Measures

The only source of pollution from the mine will be the silt wash off during monsoon. The measures proposed for control of water pollution are mentioned below:

- Plantation of local varieties of flora species, along the drains, so that there will be fast and healthy growth of vegetation specially along bank.
- Sand does not contain any toxic substance, which can dissolve and pollute water quality. To prevent the suspended particles joining the natural stream in the area, ramp and approach created for Sand Ghat will be blocked.
- Domestic effluent will be discharged in septic tank and soak pits temporarily proposed at 20m away from river bank of Manjara or other option as suggested by authority will be eased.

4.1.5 Implementation of Final Mine Closure Plan

At the end of mining activity, large boulders removed during the scooping of sand will be arranged in the extracted area as per procedure depicted in approved mining plan and para 2.7 of this document. This will enable to replenish the sand ghat during the monsoon period.

4.1.6 Plantation program

It is proposed to plant about 398 plants of local species during the monsoon period along bank of river and village roads.

List of Species Proposed for green Belt Development

Local species like Neem, peepal, subabhul, Karanj, Gulmohar etc will be planted.

4.1.7 Occupational Health and Safety Management

The following Occupational Health and safety Measures will be adopted in the mine leas area:

- Providing a working environment that is conducive to safety and health
- The management of occupational safety and health is the prime responsibility of mine management from the executive level to the first line supervisory level
- Employee involvement and commitment in the implementation of health and safety guidelines
- Provision of necessary personal protective equipments to all the employees
- Extensive publicity and propaganda related to safety.
- Identification and assessment of risk from health hazards at work places and taking adequate steps to reduce risks.
- Education of workers on sanitation, cleanliness, hygiene and health care.
- Periodical medical examination of all workers by medical specialist so that any adverse affect may be detected in its early stage.

Noise Induced Hearing Loss

Rotation of workers exposed to noisy premises to avoid NIHL.

4.2 Monitoring of Implementation of Environmental Management Plan with Budget:

Successful Bidder/ Sand Ghat allottee will implement the Environmental Management Plan for the amount Rs. 6.50 Lakhs on his own.

Successful Bidder/ Sand Ghat allottee will submit compliance to terms of conditions stipulated in the prior environmental clearance to the District Mining Officer and respective Tahsildar with the expenses made on implementation of environmental management plan.

District Mining Officer/respective Tahsildar will monitor the implementation of approved environmental management plan along with District Level Committee headed by District Collector as stipulated in Sand Mining Rules 2019.

After submission of satisfactory compliances on periodic the implementation compliances of approved environmental management plan, District Collector will release the EMD deposited by the Successful Bidder/ Sand Ghat allottee, otherwise the same will be forfeited.

S. No	Impact Source	Impact	Control measure	Budget/Cost
1	Transport Road	On Air Quality On Land / Rd stability/ Rd degradation	 Compaction, gradation and drainage on both sides Proper maintenance. Regular water spraying. Air quality will be monitoring at impacted village. Health Checkup of Employees 	 Rs. 50000.00 Rs. 25000.00 Rs. 100000.00 Rs. 15000.00 (For One Day Monitoring) Rs. 10000.00
2	Truck/ Tractor Movement	Air Quality	 Sand carrying trucks will be effectively covered by tarpaulin to avoid escape of fines to the atmosphere. Regular monitoring of the exhaust fumes. 	 Rs. 10000.00 (2 tarpaulin) Rs. 1000.00

			Barriers & Traffic Management Expenses	 Rs. 10000.00 (Excluding Man Power Salary which is included in labour costs)
3	Ramp and Sand Reach	Mining Operations	 Regular ramp Inspection and Ramp maintenance Provision of dusk masks. 	 Rs. 20000.00 (Excluding Man Power Salary which is included in labour costs) Rs. 10000.00
4	Bank Management	Bank Erosion/ Flood Plain management	 Green belt along bank Plantation of wide leaf tall trees on banks and grass along slanting portion of bank. (35 Saplings) 	Rs.17500.00 (for Green Belt Development)
5	Transportation on Village Roads	Dust Control	• Green belt along village Rd (363 Saplings)	Rs. 181800.00 (for Green Belt Development)
6	Final Mine Closer Plan implementation	Replenishment of Sand	• Gabions/ boulders will be arranged as per guidelines	Rs. 15000.00
7	Mobile toilet, sewage handling & treatment		• Mobile toilet, sewage handling & treatment	Rs.100000.00
8	Corporate Environmental Responsibility		As suggested by SEAC/SEIAA otherwise will be used for additional plantation as per approved DSR	Rs.100000.00
•	Total in Rs			Rs. 650300

ENVIRONMENTAL MANAGEMENT PLAN

FOR

SAND GHATS

AT

LATUR DISTRICT

STATE – MAHARASHTRA

Sr. No.	Name of Sand Ghat	Tahsil	Name of River	Nearest Gut No.	Area in Ha	Area in cum.	Available Sand in	Location	
						LxBxD (m ³)	Brass	Latitude	Longitude
1	Umaraga	Latur	Manjra	128	3680	160m x 23 m x 0.50 m	650	18°22' 54.3904"N	76°40' 42.7138"E

PROPONENT

DISTRICT MINING OFFICER, COLLECTOR OFFICE, LATUR

CONSULTANT

ENVIRO TECHNO CONSULT PRIVATE LIMITED

68,MAHAKALI NAGAR-2 NEAR MANEWADA SQUARE NAGPUR 440 024

JUNE 2020

Sr. No.	Section No.	Section Description	Page No.
1	1.0	Introduction to Sand Ghat	4-8
2		Introduction	4
3	2.0	Project Description and Method of Mining	9-15
4	2.0	Project Description	9
5	2.1	Method of Mining	11
6	2.2	Period of Mining	11
7	2.3	Manpower Requirement	13
8	2.4	Amenities	13
9	2.5	Existing & Proposed Land Use Pattern	14
10	2.6	Existing Flora & Fauna	14
11	2.7	Local Geology	14
12	2.8	Mine Closure Plan	14
13	3.0	Baseline Environment ,Anticipated Impacts and Management	16-31
14	3.0	Baseline Air Quality	16
15	3.1	Anticipated Impacts and Management	17
16	3.1.1	Dust Generation and Control	17
17	3.1.2	Impact due to Noise Pollution and its Management	20
18	3.1.3	Impact due to Water Pollution and its Management	20
19	3.1.4	Impact on Land and its Management	21
20	3.1.5	Impact on Socio Economic Environment	22
21	3.1.6	Impact on Ground Water Level of Surrounding Area	23
22	3.1.7	Sand Replenishment Studies	23
23	3.1.8	Land use pattern in the buffer zone	27
24	3.1.9	Biological Environment	29
25	3.1.10	Socio economic Environment	31
26	3.1.11	Occupational Health	31

27	3.1.12	Final Mine Closure Plan	31
28	4.0	Implementation, Monitoring & Budgeting to implement	32-38
29	4.1	Environmental Management Plan	32
30	4.1.1	Air Quality Management	32
31	4.1.1.1	Controlling Dust Levels	32
32	4.1.2	Noise Pollution and Ground Vibrations	34
33	4.1.2.1	Noise Pollution Control	34
34	4.1.3	Traffic Management	34
35	4.1.4	Water Quality Management	35
36	4.1.4.1	Water Pollution Control Measures	35
37	4.1.5	Implementation of Final Mine Closure Plan	35
38	4.1.6	Plantation program	36
39	4.1.7	Occupational Health and Safety Management	36
40	4.2	Monitoring of Implementation of Environmental Management Plan with Budget	37

Section 1.0 : Introduction to Sand Ghat

1.0 Introduction :

District Collector, Latur intends to auction sand ghats and appointed District Mining Officer Latur as project proponent as per sand mining guidelines dated 03.09.2019 Total 5 sand ghats were identified by Taluka level Technical Committee chaired by Tahsildar and Dy. Engineer Irrigation, Junior Geologist, Directorate of Geology and Mining, Junior Geologist G.S.D.A., representative of Maharashtra Pollution Control Board. Out of 55 sand ghats surveyed by Taluka level technical committee as per procedure defined in Sand Auction Rules 2019 dated 3.09.2019. Explored 5 sand spots out of surveyed 55 found feasible for sand scooping. Revenue of Rs 42.56 Lakhs is expected from the auction of these sand ghats.

Umbarga sand ghat proposed (over river Manjara) in Latur taluka is one of the two sand ghats proposed to cater infrastructural requirement of sand in the tahsil of Latur and adjoining areas of other talukas. All five sand ghats are on Manjara river. Details of Latur taluka Sand Ghat is as below

Table 1.0 Details of Sand Ghat :

Sr.	Name of	Tahsil	Name of	Nearest Gut	Area	Area in cum.	Available	Location	
No.	Sand Ghat		River	No.	in Ha		Sand in		
						LxBxD (m ³)	Brass	Latitude	Longitude
1	Umbarga	Latur	Manjra	128	3680	160m x 23 m x 0.50 m	650	18°22'	76°40'
								54.3904"N	42.7138"E

Table 2.0 All corner Coordinates of Sand Ghat :

Sr. No.	Latitude	Longitude
BP-1	18°22' 54.3904"N	76°40' 42.7138"E
BP-2	18°22' 53.6582"N	76°40' 42.8746"E
BP-3	18°22' 52.5904"N	76°40' 37.5398"E
BP-4	18°22' 53.3226"N	76°40' 37.379"E

SI.	Areas	
No.		Distance in kilometer / Details
1	Distance of project site from nearest rail or road bridge over the concerned River, Rivulet, Nallah etc.	Bridge on Manjra river -0.972 km SE
2	Distance from infrastructural facilities	Latur- 10 Km NWW
	Railway line	6.7 km NW
	National Highway	NH204-5.3 Km NWN
	State Highway	SH145 – 0.814 Km S
	Major District Road	Umarga Dhanegao Road– 0.740 Km N
	Any Other Road	Vil Rd-0.347 km NE
	Electric transmission line pole or tower	15 km
	Canal or check dam or reservoirs or lake or ponds	
	In-take for drinking water pump house	Check dam - 2.38 Km SE 1.007 Km NW
	Intake for Irrigation canal pumps	2.38 Km SE
3	Areas protected under international conventions, national or local legislation for their ecological, landscape, cultural or other related value	
4	Areas which are important or sensitive for ecological reasons -	No wetland is notified in district,
	Wetlands,	Manjra river,
	watercourses or other water bodies, coastal zone, biospheres, mountains, forests	Biosphere -Pachmadi 305 km N
5	Areas used by protected, important or sensitive species of flora or fauna	Mountain- Balaghat Range
5	for breeding, nesting, foraging, resting, over wintering, migration	
6	Inland, coastal, marine or underground waters	Manjra river , Coastal Area -395 Km West, Marine Water -380 Km West
7	State, National boundaries	Karnataka-36.5 Km SE
8	Routes or facilities used by the public for access to recreation or other tourist, pilgrim areas	
9	Defence installations	
10	Densely populated or built-up area, distance from nearest human habitation	Umarga – 0.836 Km NE
11	Areas occupied by sensitive man-made land uses	Latur- 10 Km NWW
	(hospitals, schools, places of worship, community facilities)	

Table 3.0 Environmental Sensitivity of Sand Ghat :

12	Areas containing important, high quality or scarce resources (ground water resources, surface resources, forestry, agriculture, fisheries, tourism,minerals)	Manjra river ,
13	Areas already subjected to pollution or environmental damage. (those where existing legal environmental standards are exceeded)	Not within 5 km study area
14	Areas susceptible to natural hazard which could cause the project to present environmental problems (earthquakes, subsidence, landslides, erosion, flooding or extreme or adverse climatic conditions)	Though Latur is under Seismic zone III, it is mentioned as high risk zone as per pervious earthquake record by Govt. of India
15	Is proposed mining site located over or near fissure / fracture for ground water recharge	Not within 5 km study area
16	 Whether the proposal involves approval or clearance under the following Regulations or Acts, namely:- (a) The Forest (Conservation) Act, 1980; (b) The Wildlife (Protection) Act, 1972; (c) The Coastal Regulation Zone Notification, 2011. If yes, details of the same and their status to be given. 	Not within 5 km study area
17	Forest land involved (hectares)	No
18	 Whether there is any litigation pending against the project and/or land in which the project is propose to be set up? (a) Name of the Court (b) Case No. (c) Orders or directions of the Court, if any, and its relevance with the proposed project. 	No

Table 4.0 Status of Statutory Clearances for Sand Ghat

2.1	Name of Sand Mine (Ghat)	Umbarga Sand Ghat Tq. Latur Dist. Latur			
2.2	Name & Address of Allottee	District Mining Officer Latur / Succesful Bidder Latur District,			
		Latur			
2.3	Status of the lease	New, Individual/ Project Proponent/Succesful Bidder for			
		auction of sand ghat by District Collector Latur.			
2.4	Mineral for which lessee	Ordinary Sand for Construction purpose			
	intends to mine				
2.5	Name & Address of the	Taluka level Technical Committee chaired by Tahsildar and			
	Prospecting Agency	Dy. Engineer Irrigation, Junior Geologist, Directorate of			
		Geology and Mining, Junior Geologist G.S.D.A.,			
		representative of Maharashtra Pollution Control Board.			
2.6	Mining Plan Approval	STC-10/2020(MP Sand/123 dated 22.06.2020			

2.7	Grampanchayat NOC	Received from Gramsabha as per public consultation procedure defined in sand mining guidelines of Maharashtra State dated 03.09.2019.
2.8	Plan Period for Activity	Up to one year from the date of allotment of sand ghat or up to scooping of Allotted/Permitted quantity mined out, whichever is earlier excluding stipulated monsoon period between 10 June -30 June

Google Image for Sand Ghat (600 m Area) :



Figure -1 : Google Image

Proposed Approach Road for Sand Ghat on Google Image



Figure -2 : Approach Road on Google Image

Approach road available over pandan rd of 0.790Km connecting Umbarga-Dhanegaon rd.

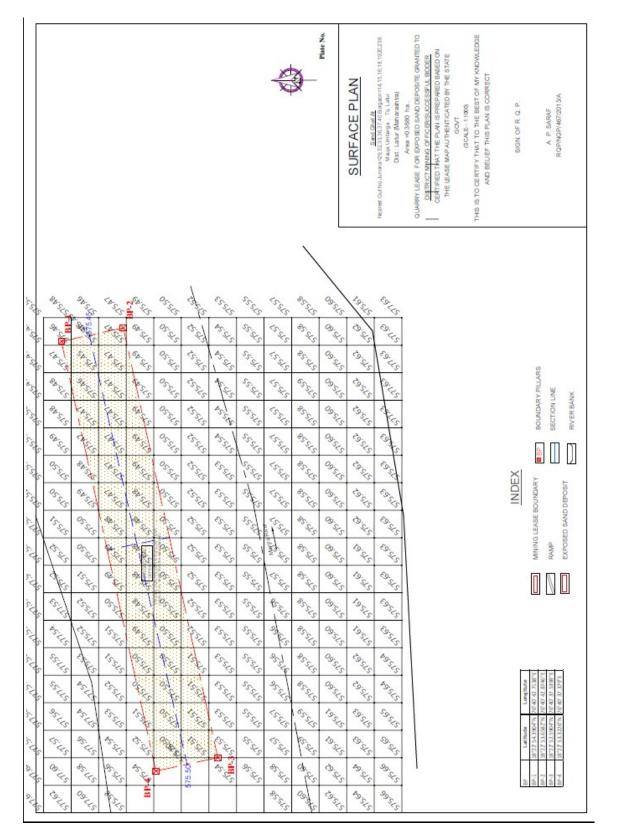
Section 2.0 : Project Description and Method of Mining

2.0 Project Description :

Need for the project: The sand ghat area has been selected in view of its existing demand for Building Grade sand for the area in and around Latur Tahsil. District Mining Officer Latur has proposed for the production of 3638 Brass of sand by proposing to follow a systematic mining process with respect to the market scenario. The individual sand reserve at the ghats as per GSDA survey is as under.

Sr.	Name of	Tahsil	Name of	Nearest Gut No.	Area in	Area in cum.	Available	Location	
No.	Sand Ghat		River		Ha		Sand in		
						LxBxD (m ³)	Brass	Latitude	Longitude
1	Umarga	Latur	Manjra	128	3680	160m x 23 m x	650	18°22'	76°40'
						0.50 m		54.3904"N	42.7138"E

Surface Plan for Umarga Sand Ghat:



2.1 Method of Mining :

The mining will be manual opencast mining method of scooping using simple tool like spade/pawdas.

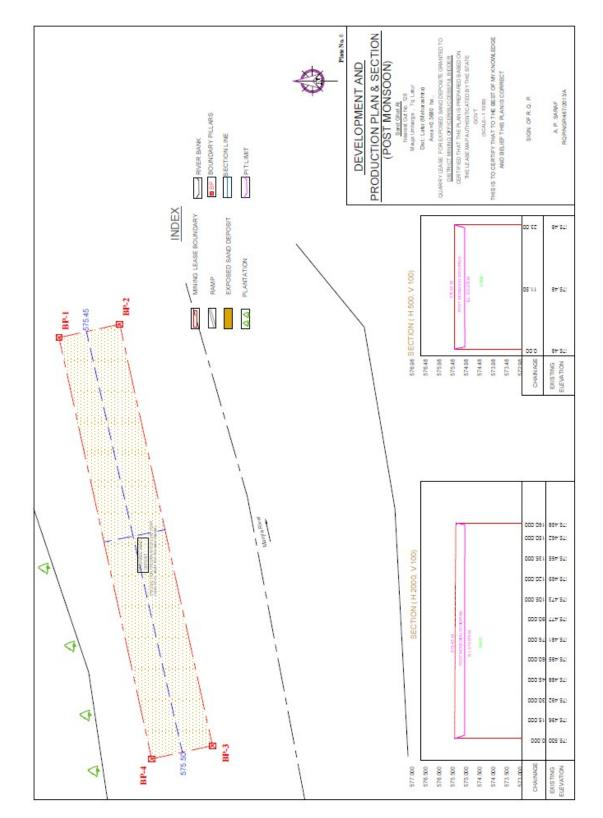
- a. Over burden/Soil Removal: No overburden/Soil is anticipated.
- b. Scooping of Sand /Loading
 The ordinary sand will be loaded manually by labours.
- c. Hauling
 Ordinary sand is transported through tractors /trucks with permissible quantity.
- d. No machinery will be utilized.

2.2 Period of Mining :

Period	Area x Depth (cu.m.)
Up to one year from the date of allotment of sand	160m x 23 m x 0.50 m
ghat or up to scooping of Allotted/Permitted	
quantity mined out, whichever is earlier excluding	
stipulated monsoon period between 10 June -30	
September of the calendar year and the rainy days	

Appearance of Sand Ghat





Production Plan for Umarga Sand Ghat :

2.3 Manpower Requirement

Sr.	Category	Nos.
No.		
1	Mining Supervisor	3
2	Tractor Drivers and Helpers	10
3	Mining Labors	5
4	Ramp Maintenance	5
6	Support Staff/Labors	5
	Total	28

About 28 labors are required to carry out the scooping activity.

2.4 Amenities :

The site services will be provided by allottee/Successful Bidder, Office, First Aid and Rest Shelters will be temporarily constructed 20m away from the bank of river.

Facility of mobile toilet with water tank of 250 ltr. will be provided at 150m away from river bank. Arrangement for periodic disposal of collection tank of mobile toilet will be ensured or otherwise toilet will be acquired on rent for workers. Sewage will be disposed off by handing over to Municipal/authorized Sewage treatment agency.

Requirement of Water for Dust Suppression & Domestic Purposes

Total water requirement for various activities during sand scooping is estimated as 1.560m³/day per sand ghat. The water will be required for dust suppression, plantation, domestic use. The activity-wise break up of the total water requirement is given below:

Purpose	Qty Required m ³ /day	
Dust suppression/ Plantation	1.0	
Domestic Use	0.560	
Total	1.560	

Water will be sourced from Grampanchayat Borewells on payment per litre cost basis. Drinking water will be provided from RO water suppliers.

2.5 Existing & Proposed Land Use Pattern :

Area	Existing Land Use	Proposed Land Use
	sq. m.	sq. m.
Area under pits	00	3680
Area under dumps	00	00
Undisturbed Area	3680	00
Area under Roads	00	00
Area under Plantation	00	00
Area under Storage	00	00
Area under Office, etc.	00	00

2.6 Existing Flora & Fauna :

Local varieties of bushes like dhavda, neem,tarota observed in the area. Mainly agricultural activity observed for Jowar, patches of toor. Natural fauna like fishes observed in the course of water stream during the monsoon period. Mice,rabbits, lizards etc found in the nearby farms find during survey whereas no endangered wild life observed. No turtle nesting observed or recorded during the survey and on records.

2.7 Local Geology :

Applied area for sand extraction is covered by dark basalt and which has been derived/ transported from black basalt of surrounding flat and well tilled area. The sand of the applied area is found to be underlain by dark basalt of the river bed.

2.8 Mine Closure Plan :

Sand scooping is permitted for one year from the date of auction excluding monsoon period between 10th June-30th September policy dated 03.09.2019 of Govt. of Maharashtra only. Before surrender of Sand Ghat to District Authority, mine closure is proposed which will help to replenish the sand during the monsoon period when there will be live flow of water in the river channel.

Guidelines As per Indian Bureau Of Mines for Final Mine Closure of Sand Ghat:

Mineral is replenish able during each monsoon. No manual reclamation is proposed. Method of SandTraps Emplace Gabions (1m height) at 200 m intervals to function as sand traps during final closure of Mine is proposed as per Sand Mining Guidelines of IBM vide letter 296/7/2000/MRC dated 16May 2011.




Figure -3

Final Closure Action Plan for Sand Ghat

(1) Leave the area from which the sand has been extracted leveled and free of any foreign debris or materials.

(2) Re-vegetate indigenous plants which were removed from areas for the mining of sand as far as is reasonably practical.

(3) Plant trees along the riverbanks with no or minimal vegetation, irrespective of signs of erosion or not (ensure that species selected are indigenous species).

(4) The surface of stockpile and sand processing areas outside the riverbed to be scarified to a depth of 500 mm, graded evenly and the topsoil previously stored, returned to its original depth over the area.

(5) Prepare the area in such a way as to stimulate / ensure the re-growth of vegetation.

(6) Prepare Sand Traps Emplace gabions (1 m height) at 200 m intervals to functions as sand traps. Boulders dug out during mining should be used for this purpose. Gabions would have to be placed at one kilometer (at the maximum) intervals on the mined out areas. The shorter gabion intervals would induce faster rehabilitation. Gabions are preferred over concrete because they would allow water to flow through, are a more natural solution. Also additional gabions can be easily laid to increase the trap height. Figure-3 is a drawing that illustrates river bed rehabilitation.

(7) Any access routes, especially if they are not beneficial to the local community would need to be ploughed and replanted with native species.

(8) Close and restore river bank where access ramps have been restored. Ensure river channel is not obstructed and that repaired bank is adequately fortified.

Section 3.0 : Anticipated Impacts and Management

3.1 Anticipated Impacts and Management

The impacts envisaged due to mining activity are evaluated based on various factors. The emission inventory of the pollutants is as follows, the main air pollutant would be dust or particulate matter generated by handling and transportation of ore. The persons employed at the above areas are likely to get lung related diseases like silicosis, after prolonged exposure to the sand particles without protective measures. But the impact of mining operations on air quality is negligible as mining involved is only scooping of sand deposits from the river bed manually and not at large scale.

3.1.1 Dust Generation and Control

There is mere possibility of dust generation due to the proposed scooping of Building Grade sand from river bed manually. There is a possibility of dust generation due to the frequent movement of public transport vehicles and tippers carrying the Building grade sand on haulage & transport road. The envisaged production of Building Grade Sand during the plan period is only 541 Brass/annum from the proposed sand ghat.

 Incremental GLC is predicted using USEPA equation considering pollution sources like transportation and mining and modeled using AERMOD-ISCST-3 model

Sr. No.	Activity	Emission Factor Kg/T		
1	Loading & Transportation	@0.0005 Kg/T		

Area Source Emission Factor Considered

Refer Chapter -11 19.2 of EPA emission manual.

Being all the sand ghats are nearby and on one stretch of river, average scooping is considered for prediction of incremental ground level concentration. Average production is calculated as 19 Tonnes/Sand Ghat/day for 260 operational days.

Area Source Emission-Production and Development

Description	Statistics
Quantity ,TPA	5150 TPA
Operational Days per Year	260 Days
Lead (m)	790 m

Predicted Emission

Activity	Emission rate gm/sec	
Transportation	0.029806713	
Total	0.029806713	

#Emission factor computed on wind speed of 1 m/sec, moisture 10% & Silt content 15 %

Accordingly Maximum incremental GLC is predicted as 0.5816µgm/cum.

Predicted Ground Level Concentrations due to Scooping of Sand is summarized as :

Sr		Name of	Tahsil	Name of	Predicted
No	Ο.	Village		River	incremental GLC in terms of
					PM ₁₀
1		Umbarga	Latur	Manjara	0.5816 µgm/cum

Predicted levels of PM₁₀were found to be within permissible limits as per NAAQ standards. In order to mitigate fugitive dust emissions and other air emissions from the project activities, the following measures are proposed to be adopted.

 The mining haulage area will be wetted by water spraying and two 1 KL mobile sprinklers

- To avoid fugitive dust emissions at the time of Screening activity, Sand screening activity will be carried so as to prevent spreading of dust.
- Effective dust suppression arrangements will be made at the ground level sand bunkers at the mines.
- Sand is transported by road through trucks. The sand will be in wet condition however if dry sand is being transported it will be wetted after loading in to the truck and shall be covered by tarpaulin sheets.

To minimize the vehicular pollution from the sand transporting vehicles, the following conditions are insisted to permit the vehicles of the transporters:

- The vehicles should be with good engine condition and should maintain pollution control certificate issued by appropriate authorities.
- Regular maintenance of transport vehicles and monitoring of vehicular emission levels at periodical intervals.
- Ambient Air quality Monitoring will be carried out at four stations on fortnightly basis to assess the air quality in and around the project for taking necessary control measures.
- Green belt development along the access roads at mine premises and near the sand mining site

3.1.2 Impact due to Noise Pollution and its Management

Noise environment in this project will be affected only by the equipment at the site and vehicular transportation. Since mining is done manually, increase in noise levels is marginal and only due to transport activities.

In order to mitigate noise generation from the project activities, the following mitigation measures are proposed:

Since the noise generating is only through movement of vehicles, strict compliance to periodical maintenance of the vehicle conditions will be insisted.

Noise monitoring at the work places shall be carried out on fortnightly basis to ensure the compliance.

3.1.3 Impact due to Water Pollution and its Management

As the project activity is carried out in the meandering part of the river bed, none of the project activities will affect the water environment. Sand is in exposed stage to scoop out and away from the river stream. In this project, it is not proposed to divert or truncate any stream. In the lean months, the proposed sand mining will not expose the base flow of the river and hence there will not be any adverse impact on surface hydrology and ground water regime due to this project. As per the Government recommendations the sand in riverbed will be extracted up to 0.5-0.7 m depth only.

Thus, the project activities will not have any adverse effect on the physical components of the environment and therefore may not have any effect on the recharge of ground waters or affect the water quality.

In order to ensure that the project activities shall not affect the Water environment, the following measures will be taken up:

- Mining is avoided during the monsoon season and at the time of floods. This will help in replenishment of sand in the river bed.
- Mining below subterranean water level will be avoided as safe guard against environmental contamination and over exploitation of resources.
- River stream will not be diverted to form in active channels.
- Ground water levels will be monitored regularly in and around sand mining project.
- Mining schedule is synchronized with the river flow direction and the gradient of the land.
- Mining at the concave side of the river channel will be avoided to prevent bank erosion.
- Meandering segment of river will be selected for mining in such a way to avoid natural eroding banks and to promote mining on naturally building meander components.

- Mining depth shall be maintained as per the guidelines and rules of Sand Mining Policy dated 03.09.2019 and recommendations of M.S.. State Ground Water Department for extraction of sand during the lease period.
- Water Quality Monitoring for the ground waters, river water and other surface waters shall be carried out seasonally to ensure that the water quality is not affected by the project activities.

Mitigation Measures to improve River Health (Manjara River)

- Municipal authorities must arrest their solid, liquid discharge at their own treatment facilities and should avoid these hazardous matters to drain in to river.
- Awareness campaign in the local people must be floated implement river management.

3.1.4 Impact on Land and its Management

Movements of vehicles sometimes cause problems to agricultural land, human habitations, noise and movement of public and also cause traffic hazards. The impacts include damage of river bank due to access ramps to river bed, soil erosion, micro disturbance to ground water, possible inducement of changed river course, contamination of sand aquifer water due to ponding. However there may not be any direct impact on soil quality of the area as the scooping activity is restricted to exposed sand ghat keeping at safe distance of 20m from bank of the river.

Proposed Mitigation Measures

- Minimum number of access roads to river bed for which cutting of river banks will be avoided and ramps are to be maintained. Access points to the river bed will be decided basing on least steepness of river bank and least human activity.
- Haulage roads parallel to the river bank and roads connecting access to river bed will be made away from bank, preferably 25 m away.

- Mining at the concave side of the river channel should be avoided to prevent bank erosion. Similarly, meandering segment of a river to be selected for mining in such a way so as to avoid natural eroding of banks
- Care will be taken to ensure that ponding is not formed in the river bed.
- Access roads from public roads and up to river bank will be aligned in such a way that it would cause least environmental damage.
- Green belt will be developed along the access roads near the sand mining site. While selecting the plant species, preference will be given for planting native species of the area.
- Villagers will be encouraged in the plantation activities by means of social forestry.

3.1.5 Impact on Socio Economic Environment

The project activities shall not have any adverse impacts on any of the common property resources of the village communities, as the sand mine lease area is not being used for any purpose by any section of the society in this region. Also the proposed sand ghat is away from public utilities like bridges, water supply schemes etc. There is no R & R involvement in this project. There is no land acquisition in this project.

The Project is expected to yield a positive impact on the socio-economic environment. It helps sustain the development of this area including further development of infrastructure facilities.

3.1.6 Impact on Ground Water Level of Surrounding Area

Scooping of sand beyond the proposed scooping depth may deplete the ground water level of the area. Hence the maximum scoopable depth of sand is restricted keeping sand bed of 2m. The scoopable limit of Sand for proposed Umbarga sand ghat is 0.5m keeping 2.0m bed depth of sand. Total Sand depth available is 2.5m.

Survey Committee includes member from GSDA, Latur and approved the depth by monitoring impact of proposed scooping of sand on ground water levels of the area.

22

3.1.7 Sand Replenishment Studies

Physical monitoring requirements of sand extraction activities should include surveyed channel cross-sections, longitudinal profiles, bed material measurements, geomorphic maps, and discharge and sediment transport measurements.

In addition to local monitoring for replenishment at specific mining sites, monitoring of the entire reach will provide information on the cumulative response of the system to sand extraction.

Because the elevation of the bed of the channel is variable from year to year, a reach-based approach to monitoring will provide a larger context for site-specific changes.

If long-term monitoring data show that there is a reach-scale trend of bed lowering the extraction could be limited.

Sand Replenishment

Physical monitoring requirements of sand extraction activities should include surveyed channel cross-sections, longitudinal profiles, bed material measurements, geomorphic maps, and discharge and sediment transport measurements.

In addition to local monitoring for replenishment at specific mining sites, monitoring of the entire reach will provide information on the cumulative response of the system to sand extraction.


Because the elevation of the bed of the channel is variable from year to year, a reach-based approach to monitoring will provide a larger context for site-specific changes.

If long-term monitoring data show that there is a reach-scale trend of bed lowering the extraction could be limited.


A concurrent type cup flow meter with fish weight of 10 kg with auto data logger is used to record the stream flow velocity.

A Punjab type silt sampler was used to collect the surface water sample for measuring the silt. Silt sample is calibrated to collect surface water sample of 1 ltr. with required arrangements to collect the surface water. Data is interpreted as below

23



cum/minute



Siltation is mapped for the rivers using slope –discharge-silt formula as below

[#]In Million Cum

Comparing theoretical methods with this year, last Year deposition

Sand Replenishment is tabulated as

Name of Sand Ghat	Method		
	Theoretical	Last Year	This Year Deposition
	in m ³	Deposition in m ³	in m ³
Umbarga	1270	New Sand Ghat	1840

Management plan for replenishment of sand ghat

At the end of mining activity, large boulders removed during the scooping of sand will be arranged in the extracted area as per procedure depicted in approved mining plan and para 2.7 of this document. This will enable to replenish the sand ghat during the monsoon period.

3.1.8 Land use pattern in the buffer zone

The land use of the 5 kms radius study area is studied by analyzing the available secondary data like SOI Toposheet, field visits etc. Most of the lands are around the river body are agricultural lands. The major activity in the buffer zone is mainly agriculture. Agriculture is the main profession of people in the study area with nearly 2/3rd of the population engaged in one or the other form of agriculture.

Anticipated Impacts

As far as impact on the land use pattern is concerned, the buffer zone will not be affected as the mining operations are totally confined to the core zone.

Dump yards are not proposed as no waste is generated. The Building Grade sand mined will be temporarily stacked in a non mineralized area of the river bed. The proposed activity of sand mining is not envisaged to cause any impacts on the topography or the water drainage pattern as the excavation carried out is only manual scooping of Building Grade sand from the river bed.

The impact on soil quality is not likely to be more intensive than the present status and hence

degradation although inevitable, is not likely to affect soil quality. The loss of the fertile soil from the agricultural lands lying along side the river bank are observed during the floods due to differential lateral deposition of sand on the land surface.

As the proposed mining of Building Gradesand from the river bed is only during the pre monsoon season of the year, river erosion is not foreseen and hence control measures are not proposed. However as a preventive measure afforestation in terms of herbs and shrubs are proposed all around the lease area.

Ground water pollution is not envisaged as the proposed activity is not generating any kind of waste such that there can be seepage of pollutants to cause any impacts.

The mining activity proposed is a manual scooping of Building Gradesand and hence no impact is envisaged on the local biodiversity.

Since no agricultural or common property lands are involved in the proposed activity action plan for abatement and compensation for the same is not proposed.

Proposed Mitigation Measures

Since the project site is a river bank mining activities will not have any major impact and since the deposits are replenished naturally. No reclamation is proposed. The proponent will plan to plant saplings every year to enrich the existing biodiversity. Local varieties available will be suitably planted so that bio-diversity is further enriched.

Avenue plantation are proposed to be carried out all along the roads connecting the mine site; the lessee has proposed to carry out plantations on either side of the village roads as a social responsibility towards the community in restoring the ecological balance in the surrounding area.

A green belt shall be developed by planting a suitable combination of trees which can grow fast and also reduce the noise levels from aesthetic point of view which will also have a positive impact.

To prevent the sand deposition on the agricultural lands various preventive measures like planting bushes all along the river bank which have extensive root system will be carried out. They will act as a barrier preventing the sand from depositing on the lands thus preserving its fertility.

27

3.1.9 Biological Environment

Baseline Status

The general observation shows moderate green cover and agricultural lands in the buffer zone. Ecological survey was carried out by field visits in the study area of 5kms radius to observe the species and to assess the status of dominance, density, frequency, abundance, etc. Besides, personal enquiries & discussion with local people and forest department officials were also conducted to get a fair idea of the existing ecological status.

Biodiversity: In the buffer zone area common varieties of crops like Soyabean, jowar,toor are seen. No floral species, which are rare or of medicinal variety have been observed in the study area. The fauna found in the area are of common variety and no endangered species are found in the study area. There are no National Parks, Sanctuary or a Biosphere Reserve within 10 kms radial distance from the mining area.

Aquatic flora and fauna: In order to study the aquatic flora and fauna of River, water samples were collected from the selected locations of the river course and were analyzed. The river harbors a variety of fishes from rohu, sipnas, wagur, chhachya, kathla and zinga, etc. It is observed that there no fauna dependant on the river bed or area nearest for its nesting The river also cradles various species of aquatic flora.

Anticipated Impacts

There is no loss of forest resources like medicinal plants, endangered & rare species as no deforestation takes place since mining is done on the banks of a river.

There will be no impact on the terrestrial biodiversity as there is no air & noise pollution due to the proposed mining activity.

Since there is no pollution of the river water due to the proposed activity the aquatic biodiversity is not affected & hence no mitigation measures are suggested. There will be no habitat fragmentation or blocking of migratory corridors as the proposed mining.

Proposed Mitigation Measures

Mitigative measures proposed are in terms of afforestation over the mined out areas. Delineation of the same will be carried out as the mining activity proceeds. It is proposed to

28

have a green belt along the bank. For which appropriate species of plants that suits the geoclimatic conditions are selected. The species selected have deep roots, fast growth and optimum penetrability to withstand the wind shall be selected, which otherwise will act as wind tunnels.

Since the project site is a river bank, mining activities will not have any major impact and since the deposits are replenished naturally no reclamation is proposed.

Afforestation

The afforestation is proposed all along the river bank for the proposed plan period, every year it is proposed to afforest saplings along the bank as per EMP. Avenue plantation will also be undertaken in a phased manner over the next 4 months . Villagers will be involved for all the afforestation activities. Care shall be taken for the protection and growth of these saplings for better survival.

As there is no proposal for deforestation, compensatory afforestation is not envisaged. But afforestation in terms of a social responsibility towards a better environment with economically beneficial plantation is proposed to be grown. A green belt i.e. varieties of herbs & shrubs all along the cultivable area of the river banks is proposed thus creating a better biotic environment.

For afforestation the species to be planted are considered keeping in view the following conditions:

Adaptation to the geo-climatic conditions of the area .

A mix of oblong and conical canopies (hts ranging 4m – 20m) Preferably evergreen trees. The species that have history of good survival and growth under similar site conditions are preferably selected.

Avenue plantation are proposed to be carried out all along the roads connecting the mine site; the lessee has proposed to carry out plantations on either side of the village roads considering it has a social responsibility towards the community in restoring the ecological balance in the surrounding area. Based on the above Neem, Peepal, Gulmohar will be planted.

3.1.10 Socio economic Environment

Baseline Environment

Socio-economic study is an integral part of the environmental study; existing as well as upcoming sand scooping will have both adverse & beneficial impacts on the environment.

It is revealed that the proposed area is well connected to the nearby major towns and cities,

the public services and utilities like Medical facilities, Electricity, Drinking water requirement.

Transportation & communication etc need to be organized for ready availability.

The basic socioeconomic needs of villages are fulfilled at large from the 25 % of royalty collected from village sand ghat. These funds are available in the District Mineral Foundation specifically for village road development, drinking water scheme to fulfill socio economic upliftment.

3.1.11 Occupational Health

Baseline Status

There is no remarkable environmental pollution due to the proposed mining as it is proposed to be a manual mining/scooping of Building Gradesand on the banks of River Manjara. Hence there will be no major occupational health hazards.

Medical & Health Facilities

First-aid facility is to be provided at the mines. The proponent will further provide related safety equipments & facilities at the proposed mine site. Medical checkups, pathological tests and medicines will be provided to all employees. Each person being employed in the mine will undergo initial medical examination with periodical examinations till they are employed at the mines.

3.1.12 Final Mine Closure Plan

At the end of mining activity, large boulders removed during the scooping of sand will be arranged in the extracted area as per procedure depicted in approved mining plan and para 2.7 of this document. This will enable to replenish the sand ghat during the monsoon period.

Section 4.0 : Implementation, Monitoring & Budgeting to implement

4.1 Environmental Management Plan

Reference to section 3.0 regarding baseline data and probable impacts and mitigation measures, the Environmental Management Plan is implemented by the Sand Ghat Allottee/ Successful Bidder. A budgetary provision of Rs 5.98 lakhs is earmarked to implement the Environment Management Plan.

4.1.1 Air Quality Management

4.1.1.1 Controlling Dust Levels

Dust is the major pollutant generated from the mining operations. Dust would be generated during mining, handling and transportation of the material. The maximum predicted value of increase in PM_{10} due to proposed mining operation would be about 0.5816 μ g/m³. This concentration will be observed within the Sand Ghat area. The concentration was found to reduce to a value of 0.01 μ g/m³ at a distance of about 1.0 km from the mining lease boundary. The impact of mining operation would be negligible beyond 1.0 km. The environmental control measures, proposed to control the fugitive dust released during the Sand scooping/ mining are given below:

MINES

- Dust masks will be provided to the workers exposed .
- Afforestation along the river bank and along the village road
- Periodic health check up for the workers shall be done
- Maintenance of plantation of wide leaf trees along river bank and tall grass along slope of river bank .
- Water tankers with spraying arrangement will be used for regular water sprinkling on village roads to ensure effective dust suppression due to transportation
 RAMP
- Ramp will be maintained regularly
- Speed limits will be prescribed for transport vehicle
- Periodic maintenance of the tractor used for transport shall be done to reduce smoke emissions
- Over filling of tractors is avoided and thus spillage on the ramp/ roads is restricted

- Sand carrying trucks will be effectively covered by tarpaulin to avoid escape of fines to the ambient air.
- No vehicle with its engine will be allow to keep idle to reduce pollutant levels and conserve riverine health.

S. No	Impact Source	Impact	Control measure
1	Transport Road	On Air Quality On Land / Rd stability/ Rd degradation	 Compaction, gradation and drainage on both sides & development of green belts Proper maintenance. Regular water spraying. Avoiding over filling of tractor and consequent spillage on the roads Air quality will be monitoring at impacted village.
2	Truck/ Tractor Movement	Air Quality	 No overloading of trucks. Sand carrying trucks will be effectively covered by tarpaulin to avoid escape of fines to the atmosphere. Enforcing speed limit. Regular monitoring of the exhaust fumes. No Engine of tractor/truck will be kept on during the filling. If possible entry be restricted to river bed
3	Ramp and Sand Reach	Mining Operations	 Regular ramp Inspection and Ramp maintenance Provision of dusk masks. Mining will be done during day time between fixed hours only.
4	Bank Management	Bank Erosion/ Flood Plain management	 Green belt along bank Plantation of wide leaf tall trees on banks and grass along slanting portion of bank.

A summary of air pollution control measures is given below:

5	Occupational Health & Safety	Safety of Workers and Mining Operations	 Providing a working environment that is conducive to safety & health
	Measures to Control Dust Inhalation		• The management of occupational safety & health is the prime responsibility of mine owner.

	Provision of necessary personal protective equipments
	• Ensuring employees at all levels receive appropriate training and are competent to carry out their duties and responsibilities
	• Provision of First Aid and Drinking Water, Temporary rest Room

4.1.2 Noise Pollution and Ground Vibrations

As no blasting is involved ground vibrations will not be measured.

Source	Туре	Intensity, dB(A)	Proposed control
Transportation through village roads		Highway model -62.8 L _{eq}	Avenue plantation,Speed breakers

4.1.2.1 Noise Pollution Control

The following noise control measures will be provided in the proposed crushing and screening plant.

- In addition, personnel working near high noise level generating sources will be provided with ear muffs
- No equipment generating Noise excluding tractor/truck will be permitted.
- No tractor engine will be kept idle.
- Conduct periodic audiometric tests for employees working close to high noise generating areas such as compressors, the loading and unloading sections, etc
- Provision of PPE's will be made and their proper usage will be ensured for hearing protection of the workers as well as visitors.

4.1.3 Traffic Management

The impacts of increase in traffic load from the proposed mine will be reduced by proper planning and implementation of the strict traffic guidelines. The following measures will be adopted to minimize the impacts of the increase in traffic density.

- Feasibility of alternative mode of transport avoiding village.
- The mineral transporting vehicles will be registered with the forest department/revenue department and only registered vehicles will be used for mineral transport.
- The PUC certificate for exhaust emissions for all the transport vehicles will be made mandatory.
- All the vehicles will be properly maintained to control emissions and noise generation.
- Drivers of all the vehicles will strictly follow traffic rules.
- Speeds of the mineral transport vehicles will be regulated.
- Overloading of the trucks/tractors will not be allowed
- The mineral transporting trucks/tractors will be properly covered with tarpaulin to avoid fugitive emissions.
- Batch transport system will be adopted in consultation with the other sand ghat operators in the area to avoid excess traffic at a time on the road.
- Mineral transportation will be done only during day time only.
- Strict action will be taken against any driver, who do not comply the traffic rules.

4.1.4 Water Quality Management

4.1.4.1 Water Pollution Control Measures

The only source of pollution from the mine will be the silt wash off during monsoon. The measures proposed for control of water pollution are mentioned below:

- Plantation of local varieties of flora species, along the drains, so that there will be fast and healthy growth of vegetation specially along bank.
- Sand does not contain any toxic substance, which can dissolve and pollute water quality. To prevent the suspended particles joining the natural stream in the area, ramp and approach created for Sand Ghat will be blocked.
- Domestic effluent will be discharged in septic tank and soak pits temporarily proposed at 20m away from river bank of Manjara or other option as suggested by authority will be eased.

4.1.5 Implementation of Final Mine Closure Plan

At the end of mining activity, large boulders removed during the scooping of sand will be arranged in the extracted area as per procedure depicted in approved mining plan and para 2.7 of this document. This will enable to replenish the sand ghat during the monsoon period.

4.1.6 Plantation program

It is proposed to plant about 350 plants of local species during the monsoon period along bank of river and village roads.

List of Species Proposed for green Belt Development

Local species like Neem, peepal, subabhul, Karanj, Gulmohar etc will be planted.

4.1.7 Occupational Health and Safety Management

The following Occupational Health and safety Measures will be adopted in the mine leas area:

- Providing a working environment that is conducive to safety and health
- The management of occupational safety and health is the prime responsibility of mine management from the executive level to the first line supervisory level
- Employee involvement and commitment in the implementation of health and safety guidelines
- Provision of necessary personal protective equipments to all the employees
- Extensive publicity and propaganda related to safety.
- Identification and assessment of risk from health hazards at work places and taking adequate steps to reduce risks.
- Education of workers on sanitation, cleanliness, hygiene and health care.
- Periodical medical examination of all workers by medical specialist so that any adverse affect may be detected in its early stage.

Noise Induced Hearing Loss

Rotation of workers exposed to noisy premises to avoid NIHL.

4.2 Monitoring of Implementation of Environmental Management Plan with Budget:

Successful Bidder/ Sand Ghat allottee will implement the Environmental Management Plan for the amount Rs. 6.41 Lakhs on his own.

Successful Bidder/ Sand Ghat allottee will submit compliance to terms of conditions stipulated in the prior environmental clearance to the District Mining Officer and respective Tahsildar with the expenses made on implementation of environmental management plan.

District Mining Officer/respective Tahsildar will monitor the implementation of approved environmental management plan along with District Level Committee headed by District Collector as stipulated in Sand Mining Rules 2019.

After submission of satisfactory compliances on periodic the implementation compliances of approved environmental management plan, District Collector will release the EMD deposited by the Successful Bidder/ Sand Ghat allottee, otherwise the same will be forfeited.

S. No	Impact Source	Impact	Control measure	Budget/Cost
1	Transport Road	On Air Quality On Land / Rd stability/ Rd degradation	 Compaction, gradation and drainage on both sides Proper maintenance. Regular water spraying. Air quality will be monitoring at impacted village. Health Checkup of Employees 	 Rs. 50000.00 Rs. 25000.00 Rs. 100000.00 Rs. 15000.00 (For One Day Monitoring) Rs. 10000.00
2	Truck/ Tractor Movement	Air Quality	 Sand carrying trucks will be effectively covered by tarpaulin to avoid escape of fines to the atmosphere. Regular monitoring of the exhaust fumes. 	 Rs. 10000.00 (2 tarpaulin) Rs. 1000.00

			• Barriers & Traffic Management Expenses	 Rs. 10000.00 (Excluding Man Power Salary which is included in labour costs)
3	Ramp and Sand Reach	Mining Operations	 Regular ramp Inspection and Ramp maintenance Provision of dusk masks. 	 Rs. 20000.00 (Excluding Man Power Salary which is included in labour costs) Rs. 10000.00
4	Bank Management	Bank Erosion/ Flood Plain management	 Green belt along bank Plantation of wide leaf tall trees on banks and grass along slanting portion of bank. (35 Saplings) 	Rs.17500.00 (for Green Belt Development)
5	Transportation on Village Roads	Dust Control	 Green belt along village Rd (315 Saplings) 	Rs. 157500.00 (for Green Belt Development)
6	Final Mine Closer Plan implementation	Replenishment of Sand	• Gabions/ boulders will be arranged as per guidelines	Rs. 15000.00
7	Mobile toilet, sewage handling & treatment		 Mobile toilet, sewage handling & treatment 	Rs.100000.00
8	Corporate Environmental Responsibility		• As suggested by SEAC/SEIAA otherwise will be used for additional plantation as per approved DSR	Rs.100000.00
•	Total in Rs			Rs. 641000.00

ENVIRONMENTAL MANAGEMENT PLAN

FOR

SAND GHATS

AT

LATUR DISTRICT

STATE – MAHARASHTRA

Sr. No.	Name of Sand Ghat	Tahsil	Name of River	Nearest Gut No.	Area in Ha	Area in cum.	Available Sand in	Location	
						LxBxD (m ³)	Brass	Latitude	Longitude
1	Andalgao	Renapur	Manjra	77,94	3600 sqm.	180m x 20 m x 0.50 m	636	18°30' 44.594"N	76°27' 57.7593"E

PROPONENT

DISTRICT MINING OFFICER, COLLECTOR OFFICE, LATUR

CONSULTANT

ENVIRO TECHNO CONSULT PRIVATE LIMITED

68,MAHAKALI NAGAR-2 NEAR MANEWADA SQUARE NAGPUR 440 024

JUNE 2020

Sr. No.	Section No.	Section Description	Page No.
1	1.0	Introduction to Sand Ghat	4-8
2		Introduction	4
3	2.0	Project Description and Method of Mining	9-15
4	2.0	Project Description	9
5	2.1	Method of Mining	11
6	2.2	Period of Mining	11
7	2.3	Manpower Requirement	13
8	2.4	Amenities	13
9	2.5	Existing & Proposed Land Use Pattern	14
10	2.6	Existing Flora & Fauna	14
11	2.7	Local Geology	14
12	2.8	Mine Closure Plan	14
13	3.0	Baseline Environment ,Anticipated Impacts and Management	16-31
14	3.0	Baseline Air Quality	16
15	3.1	Anticipated Impacts and Management	17
16	3.1.1	Dust Generation and Control	17
17	3.1.2	Impact due to Noise Pollution and its Management	20
18	3.1.3	Impact due to Water Pollution and its Management	20
19	3.1.4	Impact on Land and its Management	21
20	3.1.5	Impact on Socio Economic Environment	22
21	3.1.6	Impact on Ground Water Level of Surrounding Area	23
22	3.1.7	Sand Replenishment Studies	23
23	3.1.8	Land use pattern in the buffer zone	27
24	3.1.9	Biological Environment	29
25	3.1.10	Socio economic Environment	31
26	3.1.11	Occupational Health	31

27	3.1.12	Final Mine Closure Plan	31
28	4.0	Implementation, Monitoring & Budgeting to implement	32-38
29	4.1	Environmental Management Plan	32
30	4.1.1	Air Quality Management	32
31	4.1.1.1	Controlling Dust Levels	32
32	4.1.2	Noise Pollution and Ground Vibrations	34
33	4.1.2.1	Noise Pollution Control	34
34	4.1.3	Traffic Management	34
35	4.1.4	Water Quality Management	35
36	4.1.4.1	Water Pollution Control Measures	35
37	4.1.5	Implementation of Final Mine Closure Plan	35
38	4.1.6	Plantation program	36
39	4.1.7	Occupational Health and Safety Management	36
40	4.2	Monitoring of Implementation of Environmental Management Plan with Budget	37

Section 1.0 : Introduction to Sand Ghat

1.0 Introduction :

District Collector, Latur intends to auction sand ghats and appointed District Mining Officer Latur as project proponent as per sand mining guidelines dated 03.09.2019 Total 5 sand ghats were identified by Taluka level Technical Committee chaired by Tahsildar and Dy. Engineer Irrigation, Junior Geologist, Directorate of Geology and Mining, Junior Geologist G.S.D.A., representative of Maharashtra Pollution Control Board. Out of 55 sand ghats surveyed by Taluka level technical committee as per procedure defined in Sand Auction Rules 2019 dated 3.09.2019. Explored 5 sand spots out of surveyed 55 found feasible for sand scooping. Revenue of Rs 42.56 Lakhs is expected from the auction of these sand ghats.

Andalgaon sand ghat proposed (over river Manjara) in Renapur taluka is the only sand ghat proposed to cater infrastructural requirement of sand in the tahsil of Renapur and adjoining areas of other talukas. All five sand ghats are on Manjara river. Details of Renapur taluka Sand Ghat is as below

Table 1.0 Details of Sand Ghat :

Sr.	Name of	Tahsil	Name of	Nearest Gut	Area	Area in cum.	Available	Location	
No.	Sand Ghat		River	No.	in Ha		Sand in		
						LxBxD (m ³)	Brass	Latitude	Longitude
1	Andalgao	Renapur	Manjra	77,94	3600	180m x 20 m x	636	18°30'	76°27'
					sqm.	0.50 m		44.594"N	57.7593"E

Table 2.0 All corner Coordinates of Sand Ghat :

Sr. No.	Latitude	Longitude
BP-1	18°22' 54.3904"N	76°40' 42.7138"E
BP-2	18°22' 53.6582"N	76°40' 42.8746"E
BP-3	18°22' 52.5904"N	76°40' 37.5398"E
BP-4	18°22' 53.3226"N	76°40' 37.379"E

SI.	Areas	
No.		Distance in kilometer / Details
1	Distance of project site from nearest rail or road bridge over the concerned River, Rivulet, Nallah etc.	Bridge on Manjra river -6.78 km SE near nagzari
2	Distance from infrastructural facilities	Renapur – 13.5 Km NE
	Railway line	11.2 km SE
	National Highway	NH204-17.5 Km SE
	State Highway	SH160 – 5.17 Km SW
	Major District Road	Sindhgaon Poharegaon Road– 0.820 Km NE
	Any Other Road	Vil Rd-0.503 km E
	Electric transmission line pole or tower	15 km
	Canal or check dam or reservoirs or lake or ponds	Check dam – 1.436 Km NWN
	In-take for drinking water pump house	1.436 Km NWN
	Intake for Irrigation canal pumps	1.436 Km NWN
3	Areas protected under international conventions, national or local legislation for their ecological, landscape, cultural or other related value	
4	Areas which are important or sensitive for ecological reasons -	No wetland is notified in district,
	Wetlands,	Manjra river,
	watercourses or other water bodies, coastal zone, biospheres, mountains, forests	Biosphere -Pachmadi 450 km NE Mountain-Balaghat range
5	Areas used by protected, important or sensitive species of flora or fauna for breeding, nesting, foraging, resting, over wintering, migration	
6	Inland, coastal, marine or underground waters	Manjra river , Coastal Area -380 Km West, Marine Water -370 Km West
7	State, National boundaries	Karnataka-63 Km SE
8	Routes or facilities used by the public for access to recreation or other tourist, pilgrim areas	
9	Defence installations	
10	Densely populated or built-up area, distance from nearest human habitation	Andalgaon – 0.700 Km NE
11	Areas occupied by sensitive man-made land uses	Latur- 16 Km SE
	(hospitals, schools, places of worship, community facilities)	

Table 3.0 Environmental Sensitivity of Sand Ghat :

12	Areas containing important, high quality or scarce resources (ground water resources, surface resources, forestry, agriculture, fisheries, tourism,minerals)	Manjra river ,
13	Areas already subjected to pollution or environmental damage. (those where existing legal environmental standards are exceeded)	Not within 5 km study area
14	Areas susceptible to natural hazard which could cause the project to present environmental problems (earthquakes, subsidence, landslides, erosion, flooding or extreme or adverse climatic conditions)	Though Latur is under Seismic zone III, it is monitored as high risk zone s per previous earthquake records by Govt. of India
15	Is proposed mining site located over or near fissure / fracture for ground water recharge	Not within 5 km study area
16	 Whether the proposal involves approval or clearance under the following Regulations or Acts, namely:- (a) The Forest (Conservation) Act, 1980; (b) The Wildlife (Protection) Act, 1972; (c) The Coastal Regulation Zone Notification, 2011. If yes, details of the same and their status to be given. 	Not within 5 km study area
17	Forest land involved (hectares)	No
18	 Whether there is any litigation pending against the project and/or land in which the project is propose to be set up? (a) Name of the Court (b) Case No. (c) Orders or directions of the Court, if any, and its relevance with the proposed project. 	No

Table 4.0 Status of Statutory Clearances for Sand Ghat

2.1	Name of Sand Mine (Ghat) Andalgaon Sand Ghat Tq. Renapur Dist. Latur				
2.2	Name & Address of Allottee	District Mining Officer Latur / Succesful Renapur District, Latur			
2.3	Status of the lease	New, Individual/ Project Proponent/Succesful Bidder for			
		auction of sand ghat by District Collector Latur.			
2.4	Mineral for which lessee	Ordinary Sand for Construction purpose			
	intends to mine				
2.5	Name & Address of the	Taluka level Technical Committee chaired by Tahsildar and			
	Prospecting Agency	Dy. Engineer Irrigation, Junior Geologist, Directorate of			
		Geology and Mining, Junior Geologist G.S.D.A.,			
		representative of Maharashtra Pollution Control Board.			
2.6	Mining Plan Approval	STC-10/2020(MP Sand/123 dated 22.06.2020			
2.7	Grampanchayat NOC	Received from Gramsabha as per public consultation procedure			

		defined in sand mining guidelines of Maharashtra State dated 03.09.2019.
2.8	Plan Period for Activity	Up to one year from the date of allotment of sand ghat or up to scooping of Allotted/Permitted quantity mined out, whichever is earlier excluding stipulated monsoon period between 10 June -30 June

Google Image for Sand Ghat (600 m Area) :



Figure -1 : Google Image



Proposed Approach Road for Sand Ghat on Google Image

Figure -2 : Approach Road on Google Image

Approach road available over pandan rd of 1.2 Km connecting Karsa rd.

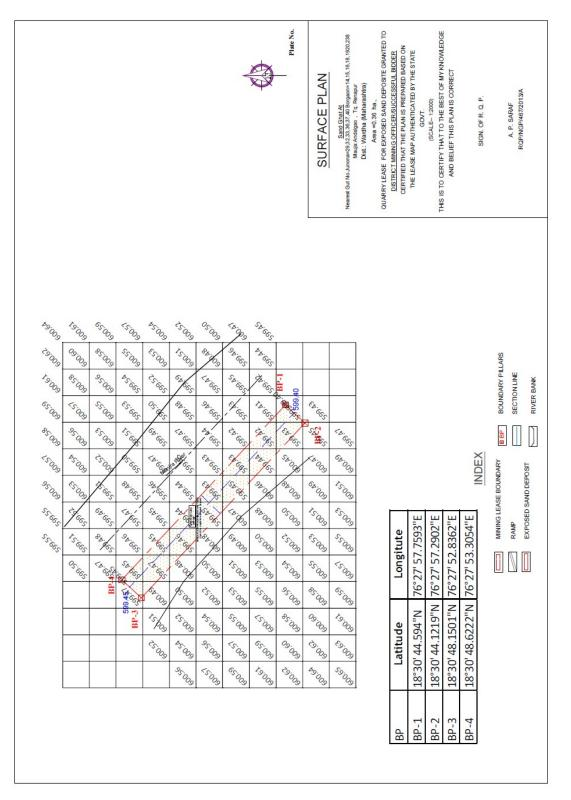
Section 2.0 : Project Description and Method of Mining

2.0 Project Description :

Need for the project: The sand ghat area has been selected in view of its existing demand for Building Grade sand for the area in and around Renapur Tahsil. District Mining Officer Latur has proposed for the production of 3638 Brass of sand by proposing to follow a systematic mining process with respect to the market scenario. The individual sand reserve at the ghats as per GSDA survey is as under.

Sr.	Name of	Tahsil	Name of	Nearest Gut No.	Area	Area in cum.	Available	Location	
No.	Sand Ghat		River		in Ha		Sand in		
						LxBxD (m ³)	Brass	Latitude	Longitude
1	Andalgao	Renapur	Manjra	77,94	3600	180m x 20 m x	636	18°30'	76°27'
					sqm.	0.50 m		44.594"N	57.7593"E

Surface Plan for Andalgaon Sand Ghat:



2.1 Method of Mining :

The mining will be manual opencast mining method of scooping using simple tool like spade/pawdas.

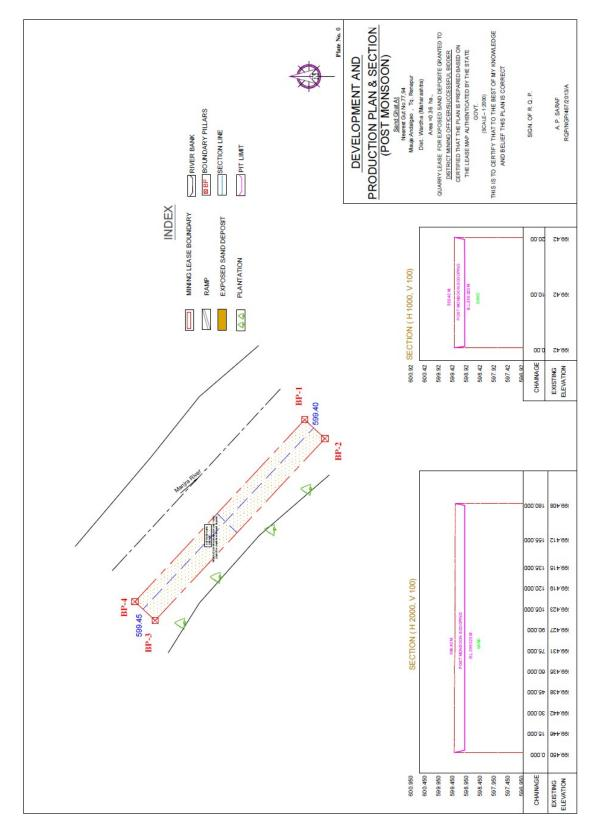
- a. Over burden/Soil Removal: No overburden/Soil is anticipated.
- b. Scooping of Sand /Loading The ordinary sand will be loaded manually by labours.
- c. Hauling Ordinary sand is transported through tractors /trucks with permissible quantity.
- d. No machinery will be utilized.

2.2 Period of Mining :

Period	Area x Depth (cu.m.)
Up to one year from the date of allotment of sand	180m x 20 m x 0.50 m
ghat or up to scooping of Allotted/Permitted	
quantity mined out, whichever is earlier excluding	
stipulated monsoon period between 10 June -30	
September of the calendar year and the rainy days	

Appearance of Sand Ghat





Production Plan for Andalgaon Sand Ghat :

2.3 Manpower Requirement

Sr.	Category	Nos.
No.		
1	Mining Supervisor	3
2	Tractor Drivers and Helpers	10
3	Mining Labors	5
4	Ramp Maintenance	5
6	Support Staff/Labors	5

About 28 labors are required to carry out the scooping activity.

Total

2.4 Amenities :

The site services will be provided by allottee/Successful Bidder, Office, First Aid and Rest Shelters will be temporarily constructed 20m away from the bank of river.

28

Facility of mobile toilet with water tank of 250 ltr. will be provided at 150m away from river bank. Arrangement for periodic disposal of collection tank of mobile toilet will be ensured or otherwise toilet will be acquired on rent for workers. Sewage will be disposed off by handing over to Municipal/authorized Sewage treatment agency.

Requirement of Water for Dust Suppression & Domestic Purposes

Total water requirement for various activities during sand scooping is estimated as 1.560m³/day per sand ghat. The water will be required for dust suppression, plantation, domestic use. The activity-wise break up of the total water requirement is given below:

Purpose	Qty Required m ³ /day	
Dust suppression/ Plantation	1.0	
Domestic Use	0.560	
Total	1.560	

Water will be sourced from Grampanchayat Borewells on payment per litre cost basis. Drinking water will be provided from RO water suppliers.

2.5 Existing & Proposed Land Use Pattern :

Area	Existing Land Use	Proposed Land Use
	sq. m.	sq. m.
Area under pits	00	3600
Area under dumps	00	00
Undisturbed Area	3600	00
Area under Roads	00	00
Area under Plantation	00	00
Area under Storage	00	00
Area under Office, etc.	00	00

2.6 Existing Flora & Fauna :

Local varieties of bushes like dhavda, neem,tarota observed in the area. Mainly agricultural activity observed for Jowar, patches of toor. Natural fauna like fishes observed in the course of water stream during the monsoon period. Mice,rabbits, lizards etc found in the nearby farms find during survey whereas no endangered wild life observed. No turtle nesting observed or recorded during the survey and on records.

2.7 Local Geology :

Applied area for sand extraction is covered by dark basalt and which has been derived/ transported from black basalt of surrounding flat and well tilled area. The sand of the applied area is found to be underlain by dark basalt of the river bed.

2.8 Mine Closure Plan :

Sand scooping is permitted for one year from the date of auction excluding monsoon period between 10th June-30th September policy dated 03.09.2019 of Govt. of Maharashtra only. Before surrender of Sand Ghat to District Authority, mine closure is proposed which will help to replenish the sand during the monsoon period when there will be live flow of water in the river channel.

Guidelines As per Indian Bureau Of Mines for Final Mine Closure of Sand Ghat:

Mineral is replenish able during each monsoon. No manual reclamation is proposed. Method of SandTraps Emplace Gabions (1m height) at 200 m intervals to function as sand traps during final closure of Mine is proposed as per Sand Mining Guidelines of IBM vide letter 296/7/2000/MRC dated 16May 2011.




Figure -3

Final Closure Action Plan for Sand Ghat

(1) Leave the area from which the sand has been extracted leveled and free of any foreign debris or materials.

(2) Re-vegetate indigenous plants which were removed from areas for the mining of sand as far as is reasonably practical.

(3) Plant trees along the riverbanks with no or minimal vegetation, irrespective of signs of erosion or not (ensure that species selected are indigenous species).

(4) The surface of stockpile and sand processing areas outside the riverbed to be scarified to a depth of 500 mm, graded evenly and the topsoil previously stored, returned to its original depth over the area.

(5) Prepare the area in such a way as to stimulate / ensure the re-growth of vegetation.

(6) Prepare Sand Traps Emplace gabions (1 m height) at 200 m intervals to functions as sand traps. Boulders dug out during mining should be used for this purpose. Gabions would have to be placed at one kilometer (at the maximum) intervals on the mined out areas. The shorter gabion intervals would induce faster rehabilitation. Gabions are preferred over concrete because they would allow water to flow through, are a more natural solution. Also additional gabions can be easily laid to increase the trap height. Figure-3 is a drawing that illustrates river bed rehabilitation.

(7) Any access routes, especially if they are not beneficial to the local community would need to be ploughed and replanted with native species.

(8) Close and restore river bank where access ramps have been restored. Ensure river channel is not obstructed and that repaired bank is adequately fortified.

Section 3.0 : Anticipated Impacts and Management

3.1 Anticipated Impacts and Management

The impacts envisaged due to mining activity are evaluated based on various factors. The emission inventory of the pollutants is as follows, the main air pollutant would be dust or particulate matter generated by handling and transportation of ore. The persons employed at the above areas are likely to get lung related diseases like silicosis, after prolonged exposure to the sand particles without protective measures. But the impact of mining operations on air quality is negligible as mining involved is only scooping of sand deposits from the river bed manually and not at large scale.

3.1.1 Dust Generation and Control

There is mere possibility of dust generation due to the proposed scooping of Building Grade sand from river bed manually. There is a possibility of dust generation due to the frequent movement of public transport vehicles and tippers carrying the Building grade sand on haulage & transport road. The envisaged production of Building Grade Sand during the plan period is only 541 Brass/annum from the proposed sand ghat.

 Incremental GLC is predicted using USEPA equation considering pollution sources like transportation and mining and modeled using AERMOD-ISCST-3 model

Sr. No.	Activity	Emission Factor Kg/T		
1	Loading & Transportation	@0.0005 Kg/T		

Area Source Emission Factor Considered

Refer Chapter -11 19.2 of EPA emission manual.

Being all the sand ghats are nearby and on one stretch of river, average scooping is considered for prediction of incremental ground level concentration. Average production is calculated as 20 Tonnes/Sand Ghat/day for 260 operational days.

Area Source Emission-Production and Development

Description	Statistics
Quantity ,TPA	5040 TPA
Operational Days per Year	260 Days
Lead (m)	790 m

Predicted Emission

Activity	Emission rate gm/sec
Transportation	0.029164722
Total	0.029164722

#Emission factor computed on wind speed of 1 m/sec, moisture 10% & Silt content 15 %

Accordingly Maximum incremental GLC is predicted as 0.5790µgm/cum.

Predicted Ground Level Concentrations due to Scooping of Sand is summarized as :

1	Sr.	Name of	Tahsil	Name of	Predicted
	No.	Village		River	incremental GLC in terms of PM ₁₀
	1	Andalgaon	Latur	Manjara	0.5790 µgm/cum

Predicted levels of PM₁₀were found to be within permissible limits as per NAAQ standards. In order to mitigate fugitive dust emissions and other air emissions from the project activities, the following measures are proposed to be adopted.

 The mining haulage area will be wetted by water spraying and two 1 KL mobile sprinklers

- To avoid fugitive dust emissions at the time of Screening activity, Sand screening activity will be carried so as to prevent spreading of dust.
- Effective dust suppression arrangements will be made at the ground level sand bunkers at the mines.
- Sand is transported by road through trucks. The sand will be in wet condition however if dry sand is being transported it will be wetted after loading in to the truck and shall be covered by tarpaulin sheets.

To minimize the vehicular pollution from the sand transporting vehicles, the following conditions are insisted to permit the vehicles of the transporters:

- The vehicles should be with good engine condition and should maintain pollution control certificate issued by appropriate authorities.
- Regular maintenance of transport vehicles and monitoring of vehicular emission levels at periodical intervals.
- Ambient Air quality Monitoring will be carried out at four stations on fortnightly basis to assess the air quality in and around the project for taking necessary control measures.
- Green belt development along the access roads at mine premises and near the sand mining site

3.1.2 Impact due to Noise Pollution and its Management

Noise environment in this project will be affected only by the equipment at the site and vehicular transportation. Since mining is done manually, increase in noise levels is marginal and only due to transport activities.

In order to mitigate noise generation from the project activities, the following mitigation measures are proposed:

Since the noise generating is only through movement of vehicles, strict compliance to periodical maintenance of the vehicle conditions will be insisted.

Noise monitoring at the work places shall be carried out on fortnightly basis to ensure the compliance.

3.1.3 Impact due to Water Pollution and its Management

As the project activity is carried out in the meandering part of the river bed, none of the project activities will affect the water environment. Sand is in exposed stage to scoop out and away from the river stream. In this project, it is not proposed to divert or truncate any stream. In the lean months, the proposed sand mining will not expose the base flow of the river and hence there will not be any adverse impact on surface hydrology and ground water regime due to this project. As per the Government recommendations the sand in riverbed will be extracted up to 0.5-0.7 m depth only.

Thus, the project activities will not have any adverse effect on the physical components of the environment and therefore may not have any effect on the recharge of ground waters or affect the water quality.

In order to ensure that the project activities shall not affect the Water environment, the following measures will be taken up:

- Mining is avoided during the monsoon season and at the time of floods. This will help in replenishment of sand in the river bed.
- Mining below subterranean water level will be avoided as safe guard against environmental contamination and over exploitation of resources.
- River stream will not be diverted to form in active channels.
- Ground water levels will be monitored regularly in and around sand mining project.
- Mining schedule is synchronized with the river flow direction and the gradient of the land.
- Mining at the concave side of the river channel will be avoided to prevent bank erosion.
- Meandering segment of river will be selected for mining in such a way to avoid natural eroding banks and to promote mining on naturally building meander components.

- Mining depth shall be maintained as per the guidelines and rules of Sand Mining Policy dated 03.09.2019 and recommendations of M.S.. State Ground Water Department for extraction of sand during the lease period.
- Water Quality Monitoring for the ground waters, river water and other surface waters shall be carried out seasonally to ensure that the water quality is not affected by the project activities.

Mitigation Measures to improve River Health (Manjara River)

- Municipal authorities must arrest their solid, liquid discharge at their own treatment facilities and should avoid these hazardous matters to drain in to river.
- Awareness campaign in the local people must be floated implement river management.

3.1.4 Impact on Land and its Management

Movements of vehicles sometimes cause problems to agricultural land, human habitations, noise and movement of public and also cause traffic hazards. The impacts include damage of river bank due to access ramps to river bed, soil erosion, micro disturbance to ground water, possible inducement of changed river course, contamination of sand aquifer water due to ponding. However there may not be any direct impact on soil quality of the area as the scooping activity is restricted to exposed sand ghat keeping at safe distance of 20m from bank of the river.

Proposed Mitigation Measures

- Minimum number of access roads to river bed for which cutting of river banks will be avoided and ramps are to be maintained. Access points to the river bed will be decided basing on least steepness of river bank and least human activity.
- Haulage roads parallel to the river bank and roads connecting access to river bed will be made away from bank, preferably 25 m away.

- Mining at the concave side of the river channel should be avoided to prevent bank erosion. Similarly, meandering segment of a river to be selected for mining in such a way so as to avoid natural eroding of banks
- Care will be taken to ensure that ponding is not formed in the river bed.
- Access roads from public roads and up to river bank will be aligned in such a way that it would cause least environmental damage.
- Green belt will be developed along the access roads near the sand mining site. While selecting the plant species, preference will be given for planting native species of the area.
- Villagers will be encouraged in the plantation activities by means of social forestry.

3.1.5 Impact on Socio Economic Environment

The project activities shall not have any adverse impacts on any of the common property resources of the village communities, as the sand mine lease area is not being used for any purpose by any section of the society in this region. Also the proposed sand ghat is away from public utilities like bridges, water supply schemes etc. There is no R & R involvement in this project. There is no land acquisition in this project.

The Project is expected to yield a positive impact on the socio-economic environment. It helps sustain the development of this area including further development of infrastructure facilities.

3.1.6 Impact on Ground Water Level of Surrounding Area

Scooping of sand beyond the proposed scooping depth may deplete the ground water level of the area. Hence the maximum scoopable depth of sand is restricted keeping sand bed of 2m. The scoopable limit of Sand for proposed Andalgaon sand ghat is 0.5m keeping 2.0m bed depth of sand. Total Sand depth available is 2.5m.

Survey Committee includes member from GSDA, Latur and approved the depth by monitoring impact of proposed scooping of sand on ground water levels of the area.

22

3.1.7 Sand Replenishment Studies

Physical monitoring requirements of sand extraction activities should include surveyed channel cross-sections, longitudinal profiles, bed material measurements, geomorphic maps, and discharge and sediment transport measurements.

In addition to local monitoring for replenishment at specific mining sites, monitoring of the entire reach will provide information on the cumulative response of the system to sand extraction.

Because the elevation of the bed of the channel is variable from year to year, a reach-based approach to monitoring will provide a larger context for site-specific changes.

If long-term monitoring data show that there is a reach-scale trend of bed lowering the extraction could be limited.

Sand Replenishment

Physical monitoring requirements of sand extraction activities should include surveyed channel cross-sections, longitudinal profiles, bed material measurements, geomorphic maps, and discharge and sediment transport measurements.

In addition to local monitoring for replenishment at specific mining sites, monitoring of the entire reach will provide information on the cumulative response of the system to sand extraction.

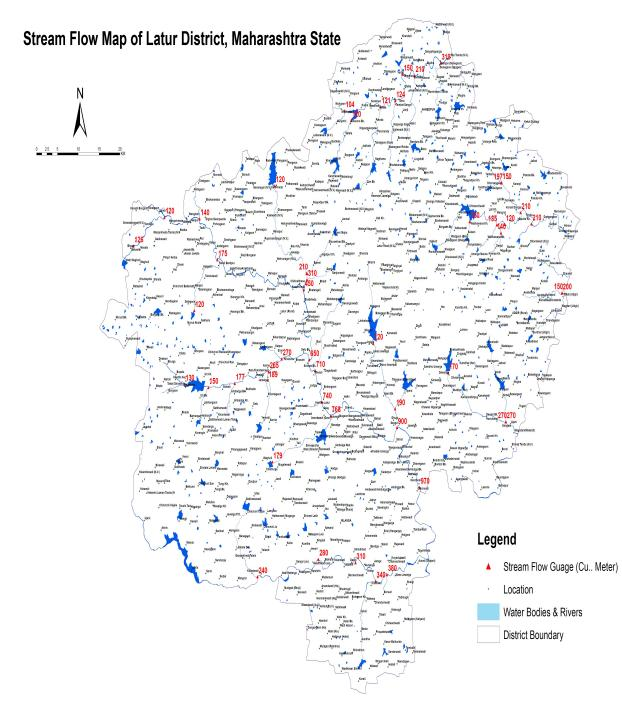
Because the elevation of the bed of the channel is variable from year to year, a reach-based approach to monitoring will provide a larger context for site-specific changes.

If long-term monitoring data show that there is a reach-scale trend of bed lowering the extraction could be limited.


A concurrent type cup flow meter with fish weight of 10 kg with auto data logger is used to record the stream flow velocity.

A Punjab type silt sampler was used to collect the surface water sample for measuring the silt. Silt sample is calibrated to collect surface water sample of 1 ltr. with required arrangements to collect the surface water. Data is interpreted as below

23



cum/minute



Siltation is mapped for the rivers using slope –discharge-silt formula as below

[#]In Million Cum

Comparing theoretical methods with this year, last Year deposition

Sand Replenishment is tabulated as

Name of Sand Ghat	Method				
	Theoretical Last Year This Year Deposi				
	in m ³	Deposition	in m ³		
		in m ³			
Andalgaon	860	2625(Yr 17-18)	1800		

Management plan for replenishment of sand ghat

At the end of mining activity, large boulders removed during the scooping of sand will be arranged in the extracted area as per procedure depicted in approved mining plan and para 2.7 of this document. This will enable to replenish the sand ghat during the monsoon period.

3.1.8 Land use pattern in the buffer zone

The land use of the 5 kms radius study area is studied by analyzing the available secondary data like SOI Toposheet, field visits etc. Most of the lands are around the river body are agricultural lands. The major activity in the buffer zone is mainly agriculture. Agriculture is the main profession of people in the study area with nearly 2/3rd of the population engaged in one or the other form of agriculture.

Anticipated Impacts

As far as impact on the land use pattern is concerned, the buffer zone will not be affected as the mining operations are totally confined to the core zone.

Dump yards are not proposed as no waste is generated. The Building Grade sand mined will be temporarily stacked in a non mineralized area of the river bed. The proposed activity of sand mining is not envisaged to cause any impacts on the topography or the water drainage pattern as the excavation carried out is only manual scooping of Building Grade sand from the river bed.

The impact on soil quality is not likely to be more intensive than the present status and hence

degradation although inevitable, is not likely to affect soil quality. The loss of the fertile soil from the agricultural lands lying along side the river bank are observed during the floods due to differential lateral deposition of sand on the land surface.

As the proposed mining of Building Gradesand from the river bed is only during the pre monsoon season of the year, river erosion is not foreseen and hence control measures are not proposed. However as a preventive measure afforestation in terms of herbs and shrubs are proposed all around the lease area.

Ground water pollution is not envisaged as the proposed activity is not generating any kind of waste such that there can be seepage of pollutants to cause any impacts.

The mining activity proposed is a manual scooping of Building Gradesand and hence no impact is envisaged on the local biodiversity.

Since no agricultural or common property lands are involved in the proposed activity action plan for abatement and compensation for the same is not proposed.

Proposed Mitigation Measures

Since the project site is a river bank mining activities will not have any major impact and since the deposits are replenished naturally. No reclamation is proposed. The proponent will plan to plant saplings every year to enrich the existing biodiversity. Local varieties available will be suitably planted so that bio-diversity is further enriched.

Avenue plantation are proposed to be carried out all along the roads connecting the mine site; the lessee has proposed to carry out plantations on either side of the village roads as a social responsibility towards the community in restoring the ecological balance in the surrounding area.

A green belt shall be developed by planting a suitable combination of trees which can grow fast and also reduce the noise levels from aesthetic point of view which will also have a positive impact.

To prevent the sand deposition on the agricultural lands various preventive measures like planting bushes all along the river bank which have extensive root system will be carried out. They will act as a barrier preventing the sand from depositing on the lands thus preserving its fertility.

27

3.1.9 Biological Environment

Baseline Status

The general observation shows moderate green cover and agricultural lands in the buffer zone. Ecological survey was carried out by field visits in the study area of 5kms radius to observe the species and to assess the status of dominance, density, frequency, abundance, etc. Besides, personal enquiries & discussion with local people and forest department officials were also conducted to get a fair idea of the existing ecological status.

Biodiversity: In the buffer zone area common varieties of crops like Soyabean, jowar,toor are seen. No floral species, which are rare or of medicinal variety have been observed in the study area. The fauna found in the area are of common variety and no endangered species are found in the study area. There are no National Parks, Sanctuary or a Biosphere Reserve within 10 kms radial distance from the mining area.

Aquatic flora and fauna: In order to study the aquatic flora and fauna of River, water samples were collected from the selected locations of the river course and were analyzed. The river harbors a variety of fishes from rohu, sipnas, wagur, chhachya, kathla and zinga, etc. It is observed that there no fauna dependant on the river bed or area nearest for its nesting The river also cradles various species of aquatic flora.

Anticipated Impacts

There is no loss of forest resources like medicinal plants, endangered & rare species as no deforestation takes place since mining is done on the banks of a river.

There will be no impact on the terrestrial biodiversity as there is no air & noise pollution due to the proposed mining activity.

Since there is no pollution of the river water due to the proposed activity the aquatic biodiversity is not affected & hence no mitigation measures are suggested. There will be no habitat fragmentation or blocking of migratory corridors as the proposed mining.

Proposed Mitigation Measures

Mitigative measures proposed are in terms of afforestation over the mined out areas. Delineation of the same will be carried out as the mining activity proceeds. It is proposed to

28

have a green belt along the bank. For which appropriate species of plants that suits the geoclimatic conditions are selected. The species selected have deep roots, fast growth and optimum penetrability to withstand the wind shall be selected, which otherwise will act as wind tunnels.

Since the project site is a river bank, mining activities will not have any major impact and since the deposits are replenished naturally no reclamation is proposed.

Afforestation

The afforestation is proposed all along the river bank for the proposed plan period, every year it is proposed to afforest saplings along the bank as per EMP. Avenue plantation will also be undertaken in a phased manner over the next 4 months . Villagers will be involved for all the afforestation activities. Care shall be taken for the protection and growth of these saplings for better survival.

As there is no proposal for deforestation, compensatory afforestation is not envisaged. But afforestation in terms of a social responsibility towards a better environment with economically beneficial plantation is proposed to be grown. A green belt i.e. varieties of herbs & shrubs all along the cultivable area of the river banks is proposed thus creating a better biotic environment.

For afforestation the species to be planted are considered keeping in view the following conditions:

Adaptation to the geo-climatic conditions of the area .

A mix of oblong and conical canopies (hts ranging 4m – 20m) Preferably evergreen trees. The species that have history of good survival and growth under similar site conditions are preferably selected.

Avenue plantation are proposed to be carried out all along the roads connecting the mine site; the lessee has proposed to carry out plantations on either side of the village roads considering it has a social responsibility towards the community in restoring the ecological balance in the surrounding area. Based on the above Neem, Peepal, Gulmohar will be planted.

3.1.10 Socio economic Environment

Baseline Environment

Socio-economic study is an integral part of the environmental study; existing as well as upcoming sand scooping will have both adverse & beneficial impacts on the environment.

It is revealed that the proposed area is well connected to the nearby major towns and cities,

the public services and utilities like Medical facilities, Electricity, Drinking water requirement.

Transportation & communication etc need to be organized for ready availability.

The basic socioeconomic needs of villages are fulfilled at large from the 25 % of royalty collected from village sand ghat. These funds are available in the District Mineral Foundation specifically for village road development, drinking water scheme to fulfill socio economic upliftment.

3.1.11 Occupational Health

Baseline Status

There is no remarkable environmental pollution due to the proposed mining as it is proposed to be a manual mining/scooping of Building Gradesand on the banks of River Manjara. Hence there will be no major occupational health hazards.

Medical & Health Facilities

First-aid facility is to be provided at the mines. The proponent will further provide related safety equipments & facilities at the proposed mine site. Medical checkups, pathological tests and medicines will be provided to all employees. Each person being employed in the mine will undergo initial medical examination with periodical examinations till they are employed at the mines.

3.1.12 Final Mine Closure Plan

At the end of mining activity, large boulders removed during the scooping of sand will be arranged in the extracted area as per procedure depicted in approved mining plan and para 2.7 of this document. This will enable to replenish the sand ghat during the monsoon period.

Section 4.0 : Implementation, Monitoring & Budgeting to implement

4.1 Environmental Management Plan

Reference to section 3.0 regarding baseline data and probable impacts and mitigation measures, the Environmental Management Plan is implemented by the Sand Ghat Allottee/ Successful Bidder. A budgetary provision of Rs 5.98 lakhs is earmarked to implement the Environment Management Plan.

4.1.1 Air Quality Management

4.1.1.1 Controlling Dust Levels

Dust is the major pollutant generated from the mining operations. Dust would be generated during mining, handling and transportation of the material. The maximum predicted value of increase in PM_{10} due to proposed mining operation would be about 0.5790 μ g/m³. This concentration will be observed within the Sand Ghat area. The concentration was found to reduce to a value of 0.01 μ g/m³ at a distance of about 1.0 km from the mining lease boundary. The impact of mining operation would be negligible beyond 1.0 km. The environmental control measures, proposed to control the fugitive dust released during the Sand scooping/ mining are given below:

MINES

- Dust masks will be provided to the workers exposed .
- Afforestation along the river bank and along the village road
- Periodic health check up for the workers shall be done
- Maintenance of plantation of wide leaf trees along river bank and tall grass along slope of river bank .
- Water tankers with spraying arrangement will be used for regular water sprinkling on village roads to ensure effective dust suppression due to transportation
 RAMP
- Ramp will be maintained regularly
- Speed limits will be prescribed for transport vehicle
- Periodic maintenance of the tractor used for transport shall be done to reduce smoke emissions
- Over filling of tractors is avoided and thus spillage on the ramp/ roads is restricted

- Sand carrying trucks will be effectively covered by tarpaulin to avoid escape of fines to the ambient air.
- No vehicle with its engine will be allow to keep idle to reduce pollutant levels and conserve riverine health.

S. No	Impact Source	Impact	Control measure
1	Transport Road	On Air Quality On Land / Rd stability/ Rd degradation	 Compaction, gradation and drainage on both sides & development of green belts Proper maintenance. Regular water spraying. Avoiding over filling of tractor and consequent spillage on the roads Air quality will be monitoring at impacted village.
2	Truck/ Tractor Movement	Air Quality	 No overloading of trucks. Sand carrying trucks will be effectively covered by tarpaulin to avoid escape of fines to the atmosphere. Enforcing speed limit. Regular monitoring of the exhaust fumes. No Engine of tractor/truck will be kept on during the filling. If possible entry be restricted to river bed
3	Ramp and Sand Reach	Mining Operations	 Regular ramp Inspection and Ramp maintenance Provision of dusk masks. Mining will be done during day time between fixed hours only.
4	Bank Management	Bank Erosion/ Flood Plain management	 Green belt along bank Plantation of wide leaf tall trees on banks and grass along slanting portion of bank.

A summary of air pollution control measures is given below:

5	Occupational Health & Safety	Safety of Workers and Mining Operations	 Providing a working environment that is conducive to safety & health
	Measures to Control Dust Inhalation		• The management of occupational safety & health is the prime responsibility of mine owner.

	Provision of necessary personal protective equipments
	• Ensuring employees at all levels receive appropriate training and are competent to carry out their duties and responsibilities
	• Provision of First Aid and Drinking Water, Temporary rest Room

4.1.2 Noise Pollution and Ground Vibrations

As no blasting is involved ground vibrations will not be measured.

Source	Туре	Intensity, dB(A)	Proposed control
Transportation through village roads		Highway model -62.8 L _{eq}	Avenue plantation,Speed breakers

4.1.2.1 Noise Pollution Control

The following noise control measures will be provided in the proposed crushing and screening plant.

- In addition, personnel working near high noise level generating sources will be provided with ear muffs
- No equipment generating Noise excluding tractor/truck will be permitted.
- No tractor engine will be kept idle.
- Conduct periodic audiometric tests for employees working close to high noise generating areas such as compressors, the loading and unloading sections, etc
- Provision of PPE's will be made and their proper usage will be ensured for hearing protection of the workers as well as visitors.

4.1.3 Traffic Management

The impacts of increase in traffic load from the proposed mine will be reduced by proper planning and implementation of the strict traffic guidelines. The following measures will be adopted to minimize the impacts of the increase in traffic density.

- Feasibility of alternative mode of transport avoiding village.
- The mineral transporting vehicles will be registered with the forest department/revenue department and only registered vehicles will be used for mineral transport.
- The PUC certificate for exhaust emissions for all the transport vehicles will be made mandatory.
- All the vehicles will be properly maintained to control emissions and noise generation.
- Drivers of all the vehicles will strictly follow traffic rules.
- Speeds of the mineral transport vehicles will be regulated.
- Overloading of the trucks/tractors will not be allowed
- The mineral transporting trucks/tractors will be properly covered with tarpaulin to avoid fugitive emissions.
- Batch transport system will be adopted in consultation with the other sand ghat operators in the area to avoid excess traffic at a time on the road.
- Mineral transportation will be done only during day time only.
- Strict action will be taken against any driver, who do not comply the traffic rules.

4.1.4 Water Quality Management

4.1.4.1 Water Pollution Control Measures

The only source of pollution from the mine will be the silt wash off during monsoon. The measures proposed for control of water pollution are mentioned below:

- Plantation of local varieties of flora species, along the drains, so that there will be fast and healthy growth of vegetation specially along bank.
- Sand does not contain any toxic substance, which can dissolve and pollute water quality. To prevent the suspended particles joining the natural stream in the area, ramp and approach created for Sand Ghat will be blocked.
- Domestic effluent will be discharged in septic tank and soak pits temporarily proposed at 20m away from river bank of Manjara or other option as suggested by authority will be eased.

4.1.5 Implementation of Final Mine Closure Plan

At the end of mining activity, large boulders removed during the scooping of sand will be arranged in the extracted area as per procedure depicted in approved mining plan and para 2.7 of this document. This will enable to replenish the sand ghat during the monsoon period.

4.1.6 Plantation program

It is proposed to plant about 515 plants of local species during the monsoon period along bank of river and village roads.

List of Species Proposed for green Belt Development

Local species like Neem, peepal, subabhul, Karanj, Gulmohar etc will be planted.

4.1.7 Occupational Health and Safety Management

The following Occupational Health and safety Measures will be adopted in the mine leas area:

- Providing a working environment that is conducive to safety and health
- The management of occupational safety and health is the prime responsibility of mine management from the executive level to the first line supervisory level
- Employee involvement and commitment in the implementation of health and safety guidelines
- Provision of necessary personal protective equipments to all the employees
- Extensive publicity and propaganda related to safety.
- Identification and assessment of risk from health hazards at work places and taking adequate steps to reduce risks.
- Education of workers on sanitation, cleanliness, hygiene and health care.
- Periodical medical examination of all workers by medical specialist so that any adverse affect may be detected in its early stage.

Noise Induced Hearing Loss

Rotation of workers exposed to noisy premises to avoid NIHL.

4.2 Monitoring of Implementation of Environmental Management Plan with Budget:

Successful Bidder/ Sand Ghat allottee will implement the Environmental Management Plan for the amount Rs. 7.63 Lakhs on his own.

Successful Bidder/ Sand Ghat allottee will submit compliance to terms of conditions stipulated in the prior environmental clearance to the District Mining Officer and respective Tahsildar with the expenses made on implementation of environmental management plan.

District Mining Officer/respective Tahsildar will monitor the implementation of approved environmental management plan along with District Level Committee headed by District Collector as stipulated in Sand Mining Rules 2019.

After submission of satisfactory compliances on periodic the implementation compliances of approved environmental management plan, District Collector will release the EMD deposited by the Successful Bidder/ Sand Ghat allottee, otherwise the same will be forfeited.

S. No	Impact Source	Impact	Control measure	Budget/Cost
1	Transport Road	On Air Quality On Land / Rd stability/ Rd degradation	 Compaction, gradation and drainage on both sides Proper maintenance. Regular water spraying. Air quality will be monitoring at impacted village. Health Checkup of Employees 	 Rs. 75000.00 Rs. 50000.00 Rs. 100000.00 Rs. 15000.00 (For One Day Monitoring) Rs. 10000.00
2	Truck/ Tractor Movement	Air Quality	 Sand carrying trucks will be effectively covered by tarpaulin to avoid escape of fines to the atmosphere. Regular monitoring of the exhaust fumes. 	 Rs. 10000.00 (2 tarpaulin) Rs. 1000.00

			• Barriers & Traffic Management Expenses	 Rs. 10000.00 (Excluding Man Power Salary which is included in labour costs)
3	Ramp and Sand Reach	Mining Operations	 Regular ramp Inspection and Ramp maintenance Provision of dusk masks. 	 Rs. 20000.00 (Excluding Man Power Salary which is included in labour costs) Rs. 10000.00
4	Bank Management	Bank Erosion/ Flood Plain management	 Green belt along bank Plantation of wide leaf tall trees on banks and grass along slanting portion of bank. (35 Saplings) 	Rs.17500.00 (for Green Belt Development)
5	Transportation on Village Roads	Dust Control	• Green belt along village Rd (480 Saplings)	Rs. 240000.00 (for Green Belt Development)
6	Final Mine Closer Plan implementation	Replenishment of Sand	• Gabions/ boulders will be arranged as per guidelines	Rs. 15000.00
7	Mobile toilet, sewage handling & treatment		• Mobile toilet, sewage handling & treatment	Rs.100000.00
8	Corporate Environmental Responsibility		• As suggested by SEAC/SEIAA otherwise will be used for additional plantation as per approved DSR	Rs.100000.00
•	Total in Rs			Rs. 763500.00

कार्यकारी सारांश

रेती उत्खननाच्या पर्यावरणीय व्यवस्थापन आराखड्याचा मसुदा

जिल्हा लातूर , महाराष्ट्र राज्य

(लातूर जिल्ह्यातील प्रस्तावित ०५ रेती घाटांच्या पर्यावरणीय जनसुनावणीकरिता)

प्रकल्प प्रवर्तक

जिल्हा खनिकर्म अधिकारी,जिल्हाधिकारी कार्यालय, लातूर

पर्यावरण सल्लागार

एन्व्हायरो टेकनो कंसल्ट प्रायव्हेट लिमिटेड ६८, महाकाली नगर -२ मानेवाडा चौकाजवळ , नागपूर ४४००२४.

जून २०२०

१.० प्रस्तावना

मा. जिल्हाधिकारी लातूर यांनी रेती/वाळू निर्गमीतीचे धोरण दि. ०३.०९.२०१९ अनुसार ०५ रेती घाट उत्खननासाठी प्रस्तावित केलेले असून जिल्हा खनिकर्म अधिकारी लातूर यांना विविध अनुमती घेणेकरिता प्रकल्प प्रवर्तक म्हणून नेमलेले आहे.

सदर ०५ रेती घाट तालुकास्तरावर मा. तहसीलदार यांच्या अध्यक्षतेखाली नेमलेल्या व भुवैद्यन्यानिक, म. प्र.नि.म.यांचे प्रतिनिधी, जलसंधारण विभागाचे प्रतिनिधी असलेल्या तालुका तांत्रिक समिती द्वारे ओपन कास्ट पद्धतीने घमेले,पावडे यांच्या साहाय्याने उत्खनन करण्याचे प्रस्तावित केलेले आहे.

पर्यावरण अनुमतीसाठी प्रस्तावित ०५ रेती घाटांची यादी खालील प्रमाणे आहे.

प्रस्तावित ०५ रेती घाटांची यादी खालील प्रमाणे आहे.

						घाटाची	ला.*रु. *खे	ाली. मी ³										
अ .क्र .	तालुका	रेती घाट	गावाचे नाव	नदी/नाला	जवळील गट न.	लांबी	रुंदी	खोली	क्षेत्र हे. मध्ये	रेती ब्रास मध्ये	हौलेज लांबी (मी)	हौलेज रुंदी (मी)	कामगार संख्या	ट्रॅक्टर संख्या	नदी किनारा झाड	हौलेज रोड वृक्षारोपण	पाणी मी ³ /दिवस	पर्यावरण व्यवस्थापन अंदाजे खरच
															वृक्षारोपण			रु. मध्ये
1	लातूर	सलगरा	सलगरा	मांजरा	384,385	170 m	18 m	0.5 m	0.3060	541	900	6	28	2	35	363	1.560	650300.00
2	लातूर	उमरगा	उमरगा	मांजरा	128	160 m	23 m	0.5 m	0.3680	650	790	6	28	2	35	315	1.560	641000.00
3	रेणापुर	आंदळगाव	आंदळगाव	मांजरा	77,94	180 m	20 m	0.5 m	0.3600	636	1200	6	28	2	35	480	1.560	763500.00
4	देवणी	बटनपूर	बटनपूर	मांजरा	48,49,50	210 m	25 m	0.5 m	0.5250	928	870	6	28	2	45	350	1.560	663500.00
5	देवणी	गौडगाव	गौडगाव	मांजरा	83,84	250m	20 m	0.5 m	0.5000	883	740	6	28	2	50	300	1.560	631000.00

• रेतीघाटांसाठी प्राप्त आवश्यक अनुमती/परवानग्या व गोषवारा.

प्रकल्प प्रवर्तक	जिल्हा खनिकर्म अधिकारी लातूर.
प्रकल्प स्थिती	नवीन, प्रस्तावित रेती घाट
उत्खनन करावयाचे खनिज	रेती/वाळू (बांधकाम योग्य)
रेतीघाट प्रस्तावित करणारी समिती	मा. तहसीलदार यांच्या अध्यक्षतेखाली नेमलेल्या व
	भुवैद्यन्यानिक, म.प्र.नि.म. यांचे प्रतिनिधी, जलसंधारण
	विभागाचे प्रतिनिधी असलेल्या तालुका तांत्रिक समिती
ग्रामपंचायत ना हरकत	ग्रामपंचायतींकडून वाळू निर्गमीतीच्या धोरणानुसार प्राप्त
उत्खननाकरिता ठरवून दिलेला कालावधी	दि. १० जुन ते ३० सप्टेंबर पर्यंतचा मानसून कालावधी वगळता
	जास्तीत जास्त १ वर्ष.

• प्रस्तावित उत्खनन पद्धत :

रेती उत्खनन टोपले,पावडे द्वारे मजुरांकरवी करण्याचे प्रस्तावित आहे.

- अ. मातीचे ढिगारा किंवा मातीचे उत्खनन करता येणार नाही.
- ब. रेती उत्खनन टोपले,पावडे द्वारे मजुरांकरवी करण्याचे प्रस्तावित आहे.
- क. उचललेली रेती ट्रॅक्टर द्वारे वाहण्याचे प्रस्तावित आहे.
- ड . ट्रॅक्टर वगळता कोणतीही अवजड व यांत्रिक मशीनरी उपयोगात आणता येणार नाही.

इ. उत्खननाकरिता ठरवून दिलेला कालावधी हा दि. १० जुन ते ३० सप्टेंबर पर्यंतचा मानसून कालावधी वगळता जास्तीत जास्त १ वर्षाकरिता प्रस्तावित आहे.

• वायू प्रदूषण उपाय योजना

अ.	प्रदूषणाचे स्रोत	अपेक्षित परिणाम	व्यवस्थापन योजना
क्र			
१	ट्रान्सपोर्ट	हवा गुणवत्ता /जमिन	•वहन मार्गाचे मजबूती करण
	रोड/रेती वहन	रास्ता मजबूती	• वहन मार्गाची देखभाल
	मार्ग	रस्त्याचा ऱ्हास	• ट्रॅक्टर मध्ये मान्यताप्राप्त क्षमतेनुसार खनिज वहन
			• उत्खनन कालावधी दरम्यान हवा दर्जा तपासणी
२	ट्रक/ट्रॅक्टर	हवा दर्जा /गुणवत्ता	•मान्यता प्राप्त क्षमते पेक्षा ट्रॅक्टर मध्ये खनिज न भरणे
	यांचे चलन		•रेती वाहन करणाऱ्या ट्रॅक्टर ट्रॉलीज टरपोलिन ने वहन
			दरम्यान झाकणे.
			●वाहनांना गती नियंत्रक बसविणे.
			•रेती घाटावर रेती ट्रॅक्टर मध्ये भरताना इंजिन बंद
			ठेवणे.
२	रेती घाट व रेती	उत्खनन प्रक्रिया	• रेतीघाट होलेज मार्गाची वारंवार दुरुस्ती व देखभाल
	घाट मार्ग		•कामगारांना डस्ट मास्क देणे.
			• रेती उत्खनन व वहन दिवसाचं करणे
8	नदी किनाऱ्याचे	नदी किनाऱ्याची झीज	• नदी किनाऱ्यावर झाडे लावणे
	व्यवस्थापन	पूर रेषा व्यवस्थापन	• नदी किनार्याच्या उतारावर हिरवळ(ग्रास) लावणे

• व्यवसाय, आरोग्य व सेवा योजना

१	धूळ कन श्वसन	कामगारांची सुरक्षितता	•कामगारांसाठी पर्यावरण पूरक व सुरक्षित वातावरण
	विषयी	व उत्खनन	तयार करणे.
	व्यवसाय		•असे वातावरण व उपाययोजना अंमल बजावणीसाठी
	सुरक्षितता,		मान्यता प्राप्त निविदाधारक/ठेकेदार उपायोजना करेल.
	आरोग्य व सेवा		•कामगारांना वैय्यक्तिक संरक्षण उपकरने प्रदान
	योजना		करण्याचे प्रस्तावित आहे.
			•कामगारांना आवश्यक प्रशिक्षण देण्याचे प्रस्तावित
			आहे.
			•प्रथोमपचार पेटी, पिण्या योग्य पाणी ,तात्पुरत्या
			निवार्याची सोय करण्याचे प्रस्तावित

• ध्वनी प्रदूषण

- कामगारांना कांन बुचे देण्याचे प्रस्तावित आहे
- ट्रॅक्टर/ट्रक व्यतिरिक्त कोणत्याही ध्वनी प्रदूषण करणाऱ्या मशीनरी प्रतिबंधित आहेत.
- ट्रॅक्टर चे एंजिने रेतीघाटावर रेती भरते वेळेस बंद ठेवण्यात येईल
- कामगारांची आरोग्य विषयक तपासणी करण्यात येईल.
- कामगारांना व अभ्यंगताना वैयक्तिक सरंक्षक उपकरणे देण्यात येईल.

•वाहतूक व्यवस्थापन

- खनिज वाहतूक करणारे वाहन फॉरेस्ट व महसूल विभागाकडे नोंदणीकृत करणे प्रस्तावित आहे.
- अश्या सर्व वाहनाकडे प्रदूषण नियंत्रण प्रमाणपत्र असण्याचे बंधनकारक असेल.
- अशी सर्व वाहने ध्वनी उत्सर्जन व धूळ/इतर उत्सर्जन संबंधी मानक द्वारे उच्च प्रतीच्या देखभाली खाली
 प्रमाणित असतील.
- असे सर्व वाहनचालक वाहतुकी संबंधी नियमांचे पालन करण्यास बध्य असतील.
- अश्या सर्व वाहनांची गती नियंत्रित केलेली असेल.
- क्षमतेपेक्षा जास्त खनिजाचे वाहन करता येणार नाही.
- खनिज वाहन करणाऱ्या वाहनांचे खनिज टरपोलिन ने झाकण्याचे प्रस्तावित आहे.
- इतर रेती ठेकेदारांसोबत समनव्यय साधून रेतीचे वाहन करण्याचे प्रस्तावित आहे जेणेकरून वाहतुकीचा खोळंबा होणार नाही.

•वृक्षारोपण योजना

- मान्सून दरम्यान (दि. १० जून ते ३० सप्टेंबर) नदी किनाऱ्यावर व वाहन मार्गावर झाडे लावण्याचे प्रस्तावित आहे.
- नीम, पिंपळ, करंज, गुलमोहर अशी स्थानिक झाडे लावण्याचे प्रस्तावित आहे.
- मान्य निविदाधारक/रेती ठेकेदार ह्या पर्यावरण व्यवस्थापन योजनेचे टेबल करा. १ अनुसार दिलेल्या
 व्यवस्थापन अंदाजानुसार क्रियान्वयन करण्याचे प्रस्तावित आहे.

लातूर जिल्हा रेती घाट पर्यावरण व्यवस्थापन योजना

• मान्य निविदाधारक /रेती ठेकेदार सादर पर्यावरण व्यवस्थापन योजना क्रियान्वयनाचा अनुपालन अहवाल जिल्हा खनिकर्म अधिकारी , तत्सम तहसीलदार यांना सादर करेल.

 जिल्हा खनिकर्म अधिकारी/तत्सम तहसीलदार हा पर्यावरण व्यवस्थापन योजनेच्या क्रियान्वयनाची वेळोवेळी खात्री करतील व मा. जिल्हा अधिकारी यांच्या अध्यक्षतेखालील समितीला अहवाल वाळू निर्गमीती
 च्या धोरण मध्ये सुचविल्याप्रमाणे सादर करतील.