# **Executive Summary Report**

## Residential Building (Redevelopment Project) Under Reg. No. 33 (7). Of D.C.R 1991 for Mumbai City.

Of

"Narayan Bhuvan" Plot No. 103, C.S. No.: 1813, Shivaji Park Scheme, Mahim Div., G/N Ward, Dadar (W) Mumbai - 28

Presented By: Abhishek Poreddiwar Environment Consultant For M/s Buildarch Land Developers Pvt. Ltd. "Sankalp", S. H. Paralkar Marg, Shivaji Park, Dadar (W). Mumbai – 400 028

## Index

Sr	. No.	Content	Page No.
1		Objectives	3
2		The Project	4
	2.1	Introduction	4
	2.2	Location	4
	2.3	Topography	5
	2.4	Baseline Data	5
	2.5	Coastal Zone Management Plan	8
	2.6	Ecology	9
	2.7	Geology	9
	2.8	Traffic Pattern	9
	2.9	Proposed Activities / Area Statement	9
	2.10	Location Advantages	11
3		<b>Constructional Phase</b>	12
	3.1	Utilities	12
	3.2	<b>Construction Procedures</b>	14
	3.3	Environment	15
4		<b>Operational Phase</b>	21
	4.1	Utilities	21
	4.2	Environment	22
	4.3	Traffic Management	25
	4.4	Disaster Management	25
	4.5	Safety	26
	4.6	Fire Protection	26
	4.7	Socio-Economic	27
5		Conclusion	28

- To establish the base line Environmental Conditions on the project site based on available data.
- To identify the Significant Environmental Impact & any Special Issues associated with the proposed project, in the Check List format.
- To provide brief Environmental Management Plan to mitigate the adverse impact due to proposed development.

\* <u>Simple Checklists Method of Impact Assessment And Anticipated</u> <u>Consequences</u> has been employed in the below summary.

In this method experts prepare comprehensive lists of environmental effects as envisaged from the information available about the project activity. This kind of list provides clues for further detailed analysis and induces thoughts about anticipated effects. This list has to be perfect otherwise some factors may be missed out. However maximum care has been taken in preparing this Environment Report to avoid such lacunae.

There should be no reason to doubt the completeness of this list because huge reference material is already available in the literature for this purpose, besides if some points are missed out then they may be incorporated at a later stage.

The environment impact prediction is done based on;

- a) Magnitude of Impact
- b) Extent of Impact
- c) Duration of Impact.

Using the above information an Evaluation of the Environmental Impact is made.

In order to mitigate the results of this evaluation an <u>Environmental</u> <u>Management Plan</u> has then been proposed.

#### THE PROJECT:

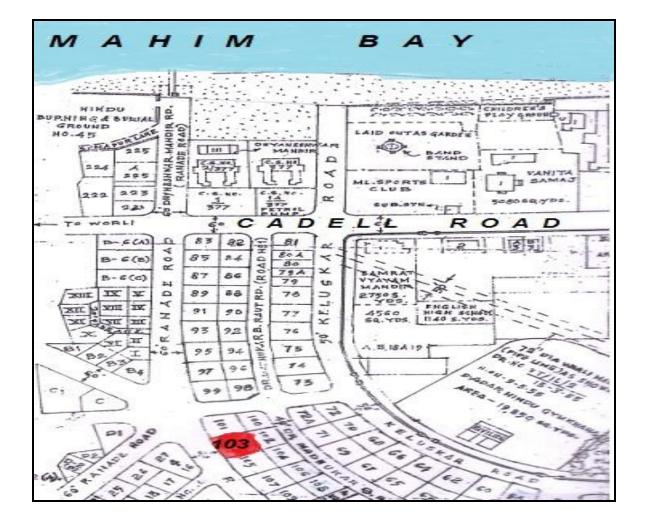
#### 2.1 INTRODUCTION:

2)

M/s Buidarch Land Developers Pvt. Ltd. is proposing redevelopment of old dilapidated structure "Narayan Bhuvan" situated on Plot bearing No. 103, C.S No. 1813, of Shivaji Park Scheme, Mahim Division, G/N Ward, Mumbai – 400 028. The site falls in CRZ – II area as per approved CZMP for Mumbai and also on the landward side of existing 90 Ft road i.e. Cadell Road in approved Coastal Zonal Management Plan.

#### 2.2 LOCATION:

The project is located on Plot No. 103, Bearing C.S. No. 1813, of Shivaji Park Scheme, Mahim Division, G/N Ward, Mumbai - 28. The plot is about 1 K.M. away from Dadar Railway Station on Shivaji Park Road No. 03.



#### Location Map:

4

#### 2.3 TOPOGRAPHY:

As proposed project is Redevelopment. Existing building is residential and proposed one is also residential hence there will not be any change in Land use during excavation for building foundation up to building footprint only. Remaining land area will not be disturbed. Natural Topography will be retained. Top soil will be preserved during construction and reused in landscaping work.

#### 2.4 BASELINE DATA:

#### **2.4.1** METEROLOGICAL DATA:

The project area has the following values of various parameters as mentioned in the table below: –

#### Parameter Values:

Parameter		Values
Temperature	Minimum 18 °C	Maximum 40 °C
Relative Humidity	Minimum 27%	Maximum 70%
Rainfall	7	22 mm

Out of total rainfall, 80% rainfall is experienced during July to September.

#### **2.4.2** LAND ENVIRONMENT:

The region is situated on plan terrain. The soil and sub surface is non-rocky. Topographically the region is flat terrain and there is no major level difference at the site.

#### **2.4.3** AIR ENVIRONMENT:

The general air environment is good; due to sea-breeze, since the site is located close to the Arabian Sea, the major pollutants caused due to Vehicular Emissions are swept away.

To establish the baseline scenario of ambient air quality in the region a study was conducted.

The results of ambient air quality show the levels at different locations in the study area and are presented below;

#### Air Quality Testing:

Parameters	Months &	S.P.M	R.S.P.M	SOx	NOx	CO	Pb
Locations	Year	(µg / m³)	(µg / m³)	(µg / m³)	(µg / m³)	(µg /m³)	(µg / m³)
			/				0.04
Near Dadar	November	46	69	0.1	0.2	Not	<0.01
Railway	'12					Detected	
Station,							
Dadar (W)							
Near Parel	November	47	66	Not	0.1	Not	<0.01
Station,	'12			Detected		Detected	
Parel (E)							
Near	November	54	76	Not	0.1	Not	<0.01
Bandra	'12			Detected		Detected	
Station,							
Bandra (W)							
Near Sion	November	58	77	0.3	0.1	Not	<0.01
Station,	'12					Detected	
Sion (E)							
Permissib	le Limits	60.00	100.00	80.00	80.00	2.00	1.00

#### **2.4.4** WATER ENVIRONMENT:

Hydro geologically this region is sound. The main source of water is Municipal Corporation of Greater Mumbai.

a) Surface Water

The study area is a region of high rainfall. The nearest major surface water source is the Arabian Sea.

#### b) Ground Water

Various ground water sources in the study region consist of Bore wells, Open Wells and Tube Wells. Moreover, Rain Water Harvesting has been planned to recharge the ground water after completion of construction.

#### Water Quality Analysis:

Parameters (Chemical)	Result	Limits	Units
pН	7.45	6.5 – 8.5	_
Total Dissolved Solids	565	Max 500	mg / I
Total Hardness	389.6	Max 300	mg / I
Salinity	0.53	Not Specified	ppt (%)

Sulphates	Sulphates 35.4		mg / I
Phosphates	Nil	Not Specified	mg / I
Nitrates	4	45	mg / I
COD	282	Not Specified	mg / I
Total Suspended	32	Not Specified	mg / I
Solids			
Parameter			
(Microbiological)			
Coliform (MPN)	221	10 Max	/ 100 ml
Escherichia Coli	Present	Absent	/ 100ml

#### 2.4.5 NOISE ENVIRONMENT:

Noise of Vehicular traffic is the main source of noise at the project site.

Noise quality was monitored at 5 different locations and the noise levels vary depending upon time i.e. Day or Night.

Below is the Noise Quality Data in the study area.

Paran	Parameters		Time	Night Time		
Locations	Month & Year	Max (dB)	Min (dB)	Max (dB)	Min (dB)	
Near Dadar Station, Dadar (W)	November'12	86	72	73	50.1	
Near Parel Station Parel (E)	November'12	81	66	65	49.4	
Near Bandra Station, Bandra (W)	November'12	79	64.4	68	52	
Near Sion Station, Sion (E)	November'12	83	70.4	72.3	71.1	
Permissi	ble Limits	<75		<7	70	

#### **Noise Quality Testing:**

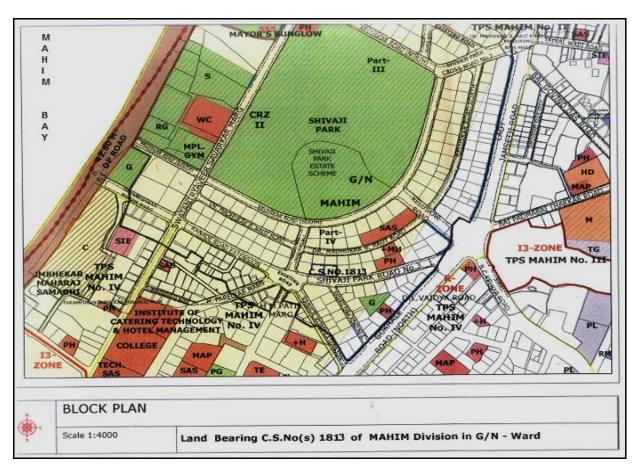
#### 2.4.6 LAND USE AND SOIL:

The study area is pre-dominantly a well developed urban agglomeration and hence the land use is essentially Residential in nature. The soil quality analyzed indicates that mainly it is plain terrain. The surface soil type is non-rocky; it is a mixture of gravel, small boulders and Grayish to Yellowish Clayey Soil. The land is situated in mixed zone.

#### 2.5 COASTAL ZONE MANAGEMENT PLAN:

This project is redevelopment of residential building. Sea water will not be affected as generated solid wastes will be disposed as per the MCGM norms. There is established infrastructure already provided by MCGM such as under ground drainage, sewage and drinking water pipe lines.

The Coastal Ecology will not be affected in any way. Moreover, the existing conditions at the sea-coast level are pleasant compared to other locations as the solid waste is not being dumped along the coastal-line. There is no chance of finding any endangered species near the sea-coastal area.



#### Coastal Zone Management Plan (1:4000):

#### 2.6 ECOLOGY:

Assessment of existing environmental status; flora, fauna, demographic, Socio-Economic factors and land use pattern within an area of 7 Kms radius from the proposed site was done.

The Flora and Fauna in and around the subject plot consists of various types of trees, shrubs and herbs, climber, common birds such as crows, pigeons, sparrows etc and animals.

The plot has some trees which are mostly in the periphery of the site. In order to provide adequate Car Parking Area to the inhabitants of the proposed residential building, as per DC Regulations of '91, some trees might have to be felled. This will be done only after procuring the requisite permission from the Tree Authority/Garden Department of the MCGM and as per their guidelines and regulations and after the requisite fees are paid, the necessary number of trees will be either planted or replanted.

#### 2.7 GEOLOGY:

Mumbai is classified under the Seismic Zone III of the Bureau of Indian Standards (BIS) 2000. Construction of the entire building will be Earthquake Resistant. It shall comply with the required IS Specifications for Construction in Seismic Zone III. Geotechnical investigations are done and stratum has safe bearing capacity more than 20 T/Sq Mtrs. at 1.5 Mtrs. depth.

#### 2.8 TRAFFIC PATTERN:

The traffic survey to ascertain the traffic density in the study area was conducted for one day at the Shivaji Park Rd No. 3 near the project site. The traffic survey was carried out covering both opposing directions. The number of vehicles is presented in the following table;

Date	Cars/ Jeeps	Buses / Tempos/ LCV	Two Wheelers
25/10/2012	3256	624	1093
26/10/2012	3433	695	1877
Average	3343	654	1482

#### Vehicular Traffic Data:

It is observed that the road is 60 Mtrs wide. The road is used to connect Cadell Road and L. J. Road. During peak hours maximum traffic on Shivaji Park Road No.3 is not heavy.

#### 2.9 **PROPOSED ACTIVITIES:**

The proposed area of the plot redevelopment of residential building is admeasuring about 473.25 Sq. Mt. The details of which are as follows;

#### Area Statement:

Sr. No.	Description	Area (Sq. mt.)
1.	Plot Area	473.25 m <sup>2</sup>
2	Deductions (for Road Set Back, D.P. Road, etc .)	NIL
3.	Net Plot Area (1-2)	473.25 m <sup>2</sup>
4.	R.G.	N.A
5.	F.S.I Permissible	2.5
6.	Permissible Built Up Area	1183.13 m <sup>2</sup>
7	Total Built Up Area Proposed	1183.12 m <sup>2</sup>
8.	Total Construction Area Proposed (FSI + Non FSI)	2461 m <sup>2</sup>

#### 2.9.1 PROJECT DEVELOPMENT DETAILS:

### Proposed Development:

01	Residential Building + Stilt + 12 upper floors	01 Building
02	Tenements (Nos.)	16
03	Height of Building from Ground Level	48.50 Mtrs
04	Parking Required As Per MCGM (Nos.)	14
05	Parking Provided (Nos.)	16
06	Area required for Electrical Sub Station (m <sup>2</sup> )	N.A.
07	Salient Features of the Project -	
•	Earthquake Resistant Building Structure	
•	Eco-Friendly Measures, Use of Fly Ash Optimum Use of Timber	
•	Rainwater Harvesting	

#### 2.10 LOCATION ADVANTAGES:

The plot is located in a high density residential area. The plot is about 1 km away from Dadar Railway Station. The area is well developed from Residential point of view.

#### Google Location Map:



### 3) CONSTRUCTIONAL PHASE

The type of Construction Material and Equipment used during the construction phase and skilled persons involved in various construction activities on the field affect the status of environment to a great extent. The impact of construction activities on various components of environment in the project site and surrounding area is predicted in this section.

#### 3.1 UTILITIES:

The Utilities required during the construction phase are Water, Power, Fuel and Labour.

- **3.1.1** WATER: (Expected Consumption Total 3 KLD (Kilo Liter / Day) For Construction.
  - Source:- Water will be made available by Municipal Corporation of Greater Mumbai (MCGM).
  - Storage:- Water for construction will be available from Water Tanker and Drinking Water for persons working on the field will be obtained from MCGM and it will be stored in tanks made up of HDPE.
- **3.1.2** POWER: (Expected Consumption about (45 kW))
  - An Electricity supply of 45 kW will be available from BEST. It is mainly required for some construction equipments, material lift, hoist, general lighting etc.
  - All appropriate Fire & Safety measures will be taken and will be supervised by an Expert in the concerned field.
- 3.1.3 FUEL:

Diesel (31 liters / day) will be required during excavation stage. Post excavation requirement of the same will be 10 lit / day.

All the equipments are electrically driven except JCB, Poclain and Concrete Mixers.

#### **3.1.4** MANPOWER, (Expected Manpower – 25):

Approximately 25 persons will be working during the peak time of construction phase. These persons will be on the project site in 0800 hrs day shift. Except Security Personnel, who will be on the field round the clock for twenty four hours in 12 hours shift.

#### 3.1.5 LIST OF MATERIALS:

The Construction material required for the proposed redevelopment is given below.

Sr. No.	ltem	Unit	Quantity	Source	Process
01.	Grey Cement	MT	700	Silica, CaSio2	Heating, Grinding
02.	Reinforcement	MT	168	Ingots / iron Ores	Casting / TMT
	Steel				
03.	Sand & Aggregate	MT	155	River Bed / Silpoz	Crushing
04.	Standard Bricks	MT	1200	Red Soil	Heating, Moulding
05.	Timber	CFT	115	Forest	Cutting & Trimming

Note.

- a] Source: The material required for construction activities shall be procured from authorized / approved vendors only. The vendor's performance will be monitored periodically. In case of urgency or non-availability of materials from authorized / approved vendors, it will be procured from the open market to maintain the pace of the work. The mode of transport for above materials will be by trucks and / or by tempos.
- b] Storage: All the construction material shall be stored in Temporary Bins and / or Godowns constructed on site. Material will be segregated and kept / stored at identified area with proper safety / security precautions.
- c] Safety: All the safety and security majors shall be observed at construction site.

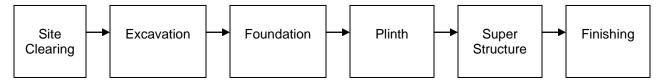
#### **3.1.6** LIST OF EQUIPMENTS:

The construction Equipments required for the Residential building is given below.

Sr. No.	Equipments	Nos	Operation	Duration
01.	JCB, Poclain	1	Diesel	Short
02.	Dumpers	2	Diesel	Short
03.	Goods lifts / Personnel	1	Electric	Total
04.	Vibrators	4	Electric	Total
05.	Dewatering Pumps	1	Electric	Total
06.	Concrete Mixers	1	Electric	Total
07.	Wood Cutting Machine	1	Electric	Total
08.	Drill Machine	1	Electric	Total

#### 3.2. CONSTRUCTION PROCEDURES:

The outline of the construction procedure is described below schematically.



#### Note:-

- 1] The project is expected to be completed within three years (Maximum) period. Construction Parameters and Quality will be strictly adhered to as per National Building Code and as per the Structural Design provided by the RCC Consultants, under his Supervision and Control. All the regulations of government authorities will be followed.
- 2] All the safety precaution will be observed as per the guidelines during the construction phase. Personal Protective Equipment (PPE) will be provided to all the personnel involved in the construction activities.
- 3] Site barricading by Corrugated Tin Sheets up to height of 5.0 Mtr will be done to protect the surrounding area of the project site from nuisance of dust.
- 4] All electrical connections & cables will be checked by authorized persons / electricians to ensure the safety of workers on field.
- 5] Water sprinkling will be done, wherever required to reduce dust in atmosphere. Plot boundary of Corrugated Tin Sheets of 5.0 Mtr height shall be provided to minimize noise level from construction activities.

- 6] The safety and security officers shall supervise the site periodically.
- 7] Safety helmets will be mandatory to all the persons present on the site during the construction activities.
- 8] Hand Gloves, Dust Masks and Welding Goggles will be provided to persons handling construction materials during the operation.
- 9] Safety belts will be provided to the persons working at height during the operation.
- 10] Safety nets will be arranged at a height of about 5.0 Mtr when the structure gets raised above the required height from the ground.
- 11] Scaffolding will be erected in all directions around the entire building at distance of 1 Mtr from the building and it will be covered with Hessian Cloth, to protect from dust / noise and any loose articles from falling outside.
- 12] Warning Boards will be displayed at prominent places.
- 13] First Aid Box will be kept at site.
- 14] All personnel will be covered under Insurance Policy.
- 15] Sufficient fire extinguishers will be kept on site.

#### 3.3 ENVIRONMENT:

The impact of construction, on various Environmental Components is predicted below.

#### **3.3.1.** WATER POLLUTION:

#### 3.3.1.1 Expected Effluent Generation: -

	WATER BALANCE (DURING CONSTRUCTION PHASE)							
Sr. No. Consumption Input KLD Loss KLD Effluent KLD								
01.	Construction Activity	3	2.97	0.03				
02.	02. Domestic (25 Site Workers) 0.25 0.20 0.05							
	Total	3.25	3.17	0.08				

The proposed water balance is presented below.

- Use: The MCGM water will be used for domestic purpose i.e. drinking water for staff and labourers working on the field whereas Water Tanker water will be used for various construction activities like Concreting, Plastering, Flooring & Finishing etc.
- 2) Effluent: There will be negligible amount of effluent generated from construction activities as the water used for Concreting, Plastering, Flooring and Finishing etc. will get evaporated / absorbed during drying / curing time. All the construction activities are physical in nature. The Domestic Effluent will be generated due to the persons working on the site who would require water for Drinking, Cleaning, Bathing etc.

#### 3.3.1.2 Treatment & Disposal: -

The Domestic Effluent generated in construction phase will be disposed off in existing MCGM Sewer, who levies extra Sewerage Tax during construction period for this purpose with the Land Under Construction (LUC) Tax.

#### **3.3.2.** AIR POLLUTION:

#### 3.3.2.1 Emission:-

Source Emission:- The source of Air Emissions is usually from the use of some equipment like Concrete Pumps, Mixers etc. which consume Diesel as fuel during their operation and emit Carbon Monoxide, Hydrocarbons, Oxides of Nitrogen and Particulate Matter etc. however mostly electrically operated equipment will be used. Fugitive Emissions i.e. Emissions from Construction Activities will be mainly of Dust. Movement of Heavy & Light vehicles, for loading and unloading of construction Material, etc. will also add to the list of emissions.

Source / Factor	Range	CPCB Limits	Average Range Before Activity	Average Range During Activity
SPM (µg / m³)	60 - 150	60	30 - 50	100 - 150
RSPM (µg / m <sup>3</sup> )	50 -100	100	50 - 60	90-100
SO2 (µg / m <sup>3</sup> )	20-40	80	10-15	10-15
NOx (μg / m <sup>3</sup> )	20-40	80	5-10	5-10

#### 3.3.2.2. Mitigation :-

Sr. No.	SOURCE		MITIGATION
		I]	All the vehicles coming to the site will be ensured to be in good condition having PUC.
01.	01. Vehicle	]	Public awareness to use Green Fuel will be done.
		]	Vehicles will be checked for compliance for Bharat Stage II engines.
		]	Noise / Dust nuisance preventions by barricading site up to 5.0 Meter height by G.I. Sheets.
02.	02. Construction Activities	]	Water sprinkling on dry site, sand.
		]	Maximum use of electrical driven construction equipment with Regular Maintenance.
		IV]	Covering entire building by Hessian Cloth will reduce dust pollution.

- 1. It is evident from the nature of operation (i.e. Construction) that the Concentration of Suspended Particulate Matter due to Dust would be higher than the other two parameters.
- 2. Control of Emission: Proper precaution will be taken to reduce the Particulate Matter by water sprinkling on the dry site area, barricading the periphery by Corrugated Tin Sheets of 5.0 Mtrs height and erecting scaffolding around the building and covering with Hessian Cloth to protect the surrounding area from dust.

The pollution generated will be controlled by, allowing vehicles that will comply with Mass Emission Standard (Bharat Stage – II) stipulated by Central Pollution Control Board – Ministry of Environment & Forest, New Delhi. Also it will be ensured that the vehicles will carry PUC certificate. To minimize Air Pollution, efforts shall be made by use of equipment, which are electric power driven.

#### 3.3.3 NOISE POLLUTION:

#### 3.3.3.1 Level: -

LOCATION	RANGE dB ( A )	
At 1 meter distance from source (Equipment)	80 to 90	
At plot boundary	60 to 70	
Traffic at site	70 to 90	
National Ambient Noise Quality Standards ( for Residential Zone )	<75	

#### 3.3.3.2 Mitigation: -

Sr. No.	SOURCE		MITIGATION
		l]	All the equipment will be run during daytime only.
01.	Construction Equipment	]	Lubrication will be applied to all the equipment at proper intervals, for smooth functioning and reduction in noise due to friction.
		I]	Work will be carried out during daytime only i.e. 7 AM to 7 PM.
02.	Construction Activities	11]	Site Barricading with Corrugated Tin Sheets will be done to protect the surrounding area from emanating noise.
03.	Construction Vehicles	]	All the vehicles coming to the site will be ensured to be in good condition and well oiled to reduce noise due to friction.
		II]	Smooth Roads will be maintained in the project site.

#### **3.3.4.** SOLID WASTE:

- Normal debris, waste concrete, soil, broken bricks, waste plasters etc. will be collected properly and will be reused for land filling in the premises. Remaining debris will be dumped on the locations identified by the MCGM, after obtaining their permission and payment of requisite fees.
- 2] Food waste and other Biodegradable Waste (Quantity about 10 Kg per day) will be segregated properly and stored in a separate bin and will be disposed off as per MCGM rules.
- 3] Metallic Waste and Paper Waste will be collected separately and will be salvaged or recycled or sold to authorized recyclers.

#### **3.3.5.** HAZARDOUS WASTE:

Hazardous Waste as Waste Machine Oil (quantity about 10 Kg per Month) will be collected in a drum with proper identification and will be reused as shuttering oil during construction.

#### **3.3.6.** TRAFFIC MANAGEMENT:

- Storage and Godown area will be properly identified.
- There will be about 5.8 Mtr. wide space for movement of vehicles and parking.
- The area for loading and unloading will be located at proper demarcated location in the premises.
- Thus the traffic management on the project site will be easily and smoothly monitored without any hindrance to the regular flow of traffic on the main road.

#### **3.3.7.** SAFETY AND FIRE PROTECTION:

 First Aid and Medical facilities will be provided to all concerned people working on the site. Personal Protective Equipment (PPE) like Helmets, Hand Gloves, Safety Shoes, Dust Masks, Ear Plugs, Welding Goggles etc. will be provided to all persons working on the field as per the requirement.

- Proper precautions will be taken for handling electrical installation, cables and electrical connections to avoid short circuit and electrical shocks.
- Fire protection equipment like Sand Buckets and Fire Extinguishers will be installed wherever required.
- All the workers are covered under Insurance Policy.
- Periodic Medical Check Up of Workers for Lungs / Eyes / Ears.

## 4) OPERATIONAL PHASE:

After completion of construction phase of the project, the necessary permissions, NOCs from concerned Government Authorities will be obtained and the project will be ready for residential use. The residential building will have average population of 100 persons.

#### 4.1 UTILITIES:

The Utilities required during the Operational Phase are as under.

- **4.1.1** WATER (Expected Consumption total 7.6 m<sup>3</sup> per day (Excl .FF reserve as directed by CFO):
  - Source: Water will be available from Municipal Corporation of Greater Mumbai (MCGM).Water conservation plan will be implemented as per MCGM norms to save the resources.
  - 2] Storage: Water for building will be stored in a closed under ground Tank of appropriate capacity constructed at the site. It will be then distributed to the overhead tanks, constructed on the terrace of the buildings through the network.
  - 3] Rain water harvesting system will be provided. It has been planned to recharge the Ground Water after completion of construction.

	Previous	Proposed
Description	Total Plot Area	Terrace Area
Area (Square. Meters.)	473.25	162
Co-efficient	0.6	0.85
Total Annual Rainfall (Meters)	2.3	2.3
Volume (m <sup>3</sup> )	653.08	316.71

- 4] About 7.6 m<sup>3</sup> / Day water will be consumed of which 5.06 m<sup>3</sup> will be for domestic purpose, 2.54 m<sup>3</sup> for flushing.
- 5] Fire Fighting reserve as directed by Chief Fire Officer.

- **4.1.2.** POWER (Expected Consumption about. 110 kW / Month):
  - 1] Electrical supply of 110 kW / Month will be available from BEST.
  - 2] D.G. Set of 85 KVA capacity will be provided as a standby source of Electric Supply as per CFO requirement.
  - 3] All Fire & Safety measures will be taken as directed by the concerned Authority.

#### Energy Saving Measures:

- Energy Efficient Fluorescent bulb lights which give approximately 30% more light output for the same Wattage and therefore require less number of fixtures and corresponding lower point wiring costs will be used for common areas.
- CFLs and / or LED fixtures will be incorporated in corridors, toilets and all circulation areas.
- Use of Solar Water heating systems will be promoted.
- Checking all sealing / closing of doors in A/C areas.
- Monitoring of daily consumption and recording of maximum demand will be done.

#### 4.1.3 FUEL:

Diesel will be required to run D.G. set in case of power switch off, hence quantity of diesel consumed will vary depending upon the usage of DG set.

- 1] Storage: Diesel and oil will be stored in drums / tins with proper identification mark / labels, in identified area only.
- 2] Fire and Safety measures will be taken as per the guidelines from concerned authority.
- 3] All safety and fire precautions will be followed.

#### **4.1.4** POPULATION (Expected Population – Approx 100):

1] There will be about 80 persons in the Residential Building. Persons for Security Services, Domestic Help, Building Maintenance Staff will be extra.

#### 4.2 ENVIRONMENT:

The impact of day to day activities on various Environmental Components are predicted below.

**4.2.1** WATER POLLUTION (Expected Effluent generation 7.35 m<sup>3</sup>/ day): The Proposed Water balance is presented below.

Sr. No.	Application	Consumption Load (Persons)	Rate of Supply (Ipcd)	Supply CMD	Loss CMD	Sewage CMD
1.	Residential Population (@ 5 Person / Tenement)	5 X 16 = 80	60 (Domestic)	4.8	0.24	4.56
			30 (Flushing)	2.4	Nil	2.4
2.	Security & Service Personnel, Servants, Building Maintenance Staff	20	13 (Domestic)	0.26	0.013	0.247
			7 (Flushing)	0.14	Nil	0.14
		<b>Total</b> (1 + 2) 7.6 0				

- Assumption 95 % sewage generation and 5 % loss from domestic use.
- 100% sewerage generation from flushing use.

#### IF INSISTED BY C.F.O

SR. NO	Application	Consumption for		Quantity
01.	Fire Fighting	One Time	As per CFO	50 CUM

**Note:** - 50 m<sup>3</sup> or as may be insisted by the CFO water will be reserved for fire fighting purposes. Fire fighting equipment will be ensured functioning properly ones in a month to keep the entire system operational in any eventuality.

**Effluent Treatment & Disposal:** - The Domestic Effluent (Water used for Bathing, from Washbasins, Kitchen Sinks etc.) of about 5.06 m<sup>3</sup> per day will be generated from the building. It will be brought down by cast iron pipes. It will be treated in proposed Grey Water Treatment Plant and the treated water will be used for Non-Domestic use such as Flushing and Gardening. The Excess Treated Water and Sewage of 2.54 m<sup>3</sup> per day will be disposed off in existing MCGM Sewer Line which in turn will be treated in the MCGM Sewage Treatment Plant in Mahim.

#### **4.2.2** AIR POLLUTION (Emission):

1] Source Emission: - About 16 Cars are expected to be accommodated

in the premises. The impact of these on Ambient Air is predicted below.

- 2] Use of CNG / LPG as fuel will be encouraged.
- 3] Ambient Air Quality (Expected Pollutants Level):-

PARAMETERS	RANGE	NATIONAL AMBIENT AIR QUALITY STANDARDS ( RESIDENTIAL ZONE)
Respirable Particulate Matter (µg / m <sup>3</sup> )	30 to 50	100
Matter (µg / m²)		
Sulphur dioxide (µg / m <sup>3</sup> )	10 to 30	80
Nox (μg / m <sup>3</sup> )	10 to 30	80

#### **4.2.3** NOISE POLLUTION (Expected Pollutants level):

- 1] Source: The source of noise will be from the operation of various equipment like, Pumps, Air Conditioning etc.
- 2] Noise Level: The predicted Noise level at the site would be about 50 to 65 dB (A), at one meter distance from the source.
- 3] Control of Noise Pollution: All the source equipment will be housed in specially built closed cells or rooms.
- 4] Water pumps will be used when required.
- **4.2.4** SOLID WASTE (Expected Waste Generation 52 Kg / day):
  - The Biodegradable solid waste will be in the tune of about 32 Kg / Day. Most of which will used for Vermicomposting.
  - The Non Biodegradable waste of about 20 Kg / day like Plastic, Waste

Bottles, Glass, Rubber, Drums, Metal, Paper Packing, Paper Cuttings, Scrubbings etc. will also be collected separately and disposed off as per MCGM rules.

- All waste will be collected in colour coded bins and will be placed at a designated area in the building premises.
- The practice of Reduce/Reuse/Recycle will be instilled in the inhabitants of the proposed building.
- **4.2.5** HAZARDOUS WASTE (Expected Waste generation 10 Kg / Month): Domestic Hazardous Waste such as Aerosol Cans, Car Batteries, Household Cleaning & Draining Agents, Styrofoam, Thermometers etc. will be collected in Special Non-Corrosive Sealed Bins and safely disposed as per MCGM standards.

#### 4.3 TRAFFIC MANAGEMENT:

- About 16 Cars per day are expected to be accommodated in the premises. The parking space will be provided under stilt / open parking area. There will be smooth movement of cars.
- There will be 6.0 Mtr wide approach road to the building from municipal road for movements of vehicles and parking.
- Traffic Management Plan System will be approved by concerned MCGM Authority.
- Thus the Traffic Management Plan system will be easily and smoothly monitored without any hindrance to the regular flow of traffic on the main road.

#### 4.4 DISASTER MANAGEMENT PLAN:

- This provision is applicable in the present case only to Safety and Fire Hazard as it is a small Residential Project.
- The only hazards envisaged here are from Fire either due to Short Circuit or Gas Cylinder in the kitchen of individual houses. There are no manmade disasters expected. We have not considered here the natural disasters such as Flooding, Earthquake etc.

 However flooding will not affect the existing Tenements as the building will be on stilts at the ground floor level and the structure as mentioned earlier is an Earthquake Resistant Building.

#### 4.5. SAFETY:

- Construction of the entire complex will be Earthquake Resistant. It shall comply with the required Indian Standards Specifications for Construction in Seismic Zone III.
- First Aid and Medical Facilities will be provided to all the concerned personnel working in the complex premises in case of accidents.
- Proper precautions will be taken at all electrical installations, cables and electrical connections to avoid short circuit and electrical shocks. All cabling will be Fire Retardant Low Smoke (FRLS) types and wires will be run in metal conduits in the building.
- Lightning Protection will be provided to the building Structures, based on National Building Code of India '2005.
- All other Safety Measures as required by Concerned Government Authorities shall be complied with.
- Exhaust fans will be provided in Kitchens and Toilets of all Tenements.

#### 4.6. FIRE PROTECTION:

- Fire Hydrant System will be provided based on NBC.
- Fire fighting equipments like sand buckets and extinguishers, will be provided wherever required in the Residential Complex.
- The Fire Fighting equipments / system will be installed and approved as per Chief Fire Officer of MCGM.
- Fire alarms will be provided on each floor.
- Manual Call Boxes will be strategically installed at stairwell and elevator exit location.

- Intercom System between floors at the helpdesk stations will be provided for all floors.
- Smoke Detectors will be provided in Kitchen area and Car Parking area.

#### 4.7. SOCIO – ECONOMIC:

- The surrounding area will also be developed from residential point of view.
- This will create opportunity for employment, which is need of the hour.
- The proposed Redevelopment envisages demolition of 75 years old dilapidated building having water losses due to old adornments, damaged underground water pipe line.
- A new building, with proper light and ventilation, new water pipe- lines and above all old tenants are made owners of their premises.

Considering the impact identification, impact prediction and consequent evaluation of the impact as stated above it is clear that the project is of a very small size, it is in the legally permitted Land Use Zone, the surrounding area is Fully Developed Urban Area with the Best Infrastructure Facilities such as Water Supply, Sewage Lines, Electricity Supply, Solid Waste Collection etc. Therefore the proposed project will have no meaningful adverse impact on the environment and the surrounding area of the project site.

All necessary pollution control measures are planned for the management of waste water and solid waste generation in the proposed building.

Under the circumstances the project may be cleared for the construction and establishment of the new Residential Building as per prevailing Development Control Rules of Municipal Corporation of Greater Mumbai.

<u>5)</u>